# TENTATIVE TRACT MAP NO. 18157

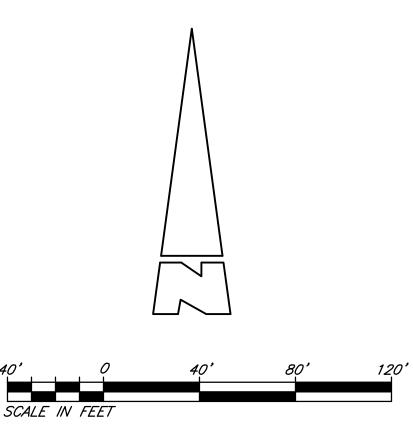
FOR CONDOMINIUM PURPOSES
IN THE CITY OF HUNTINGTON BEACH, COUNTY OF ORANGE,
STATE OF CALIFORNIA

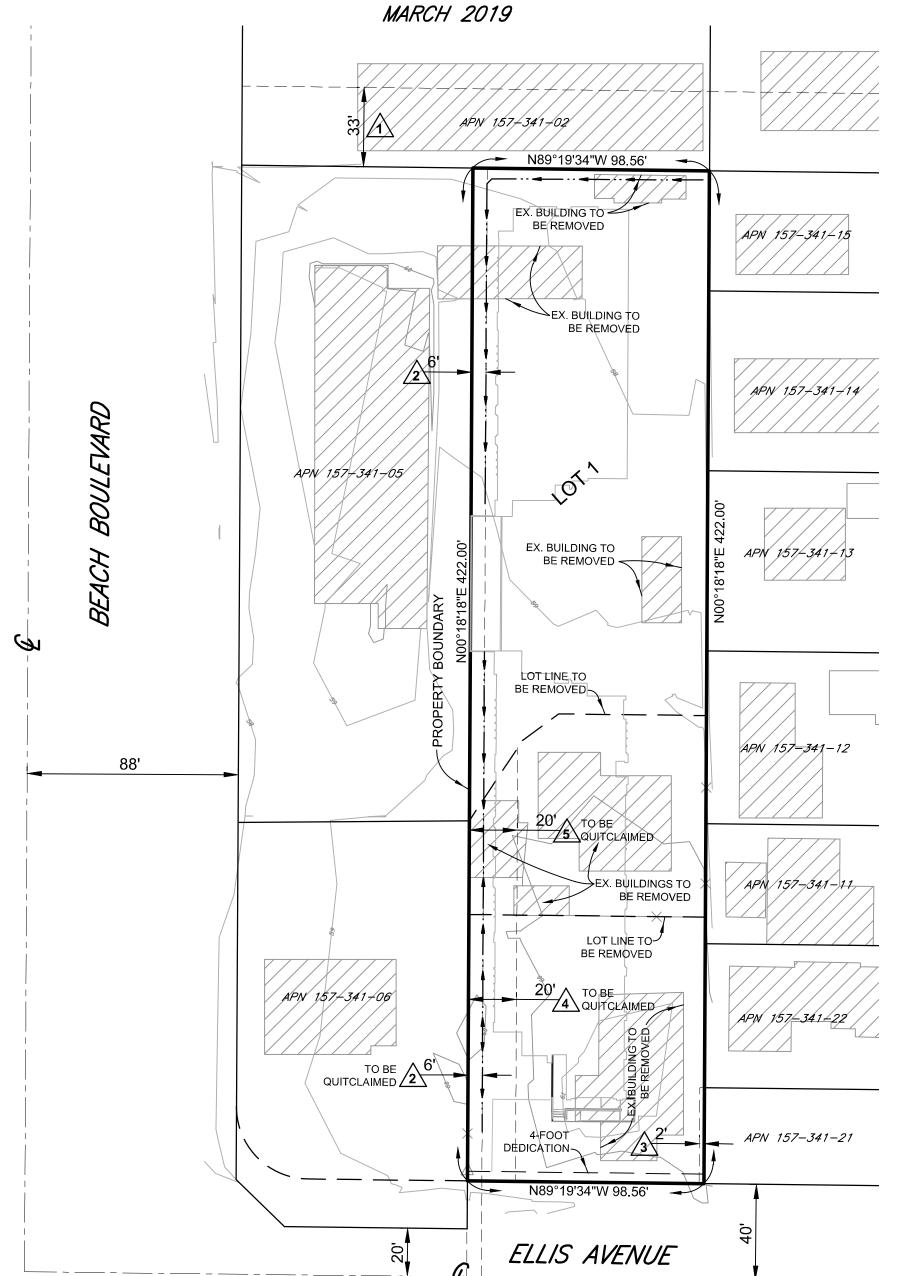
# **GENERAL NOTES:**

- 1. PREPARED: OCTOBER 2018
- 2. PROPOSED PROPERTY USE: MULTI-STORY RESIDENTIAL CONDOS; 2 LEVELS OF PARKING BELOW GROUND; BUILDING FINISHED FLOOR CONSISTENT THROUGHOUT; 1 COMMON ROOF.
- 3. GENERAL PLAN: M-SP-D MIXED USE ZONING: SPECIFIC PLAN 14
- 4. PROPOSED ZONING: MIXED USE
- 5. PROPERTY ACREAGE: 0.95 AC
- 6. EXISTING BUILDINGS ONSITE TO BE REMOVED
- 7. FEMA FLOOD INSURANCE RATE MAP: 06059C0253J, FLOOD ZONE X
- 8. TOPOGRAPHY BY FIELD SURVEY SEPTEMBER 14, 2017.

## **NUMBERED LOTS:**

LOT	AREA	WIDTH	DEPTH
1	0.95 AC	115'	422'





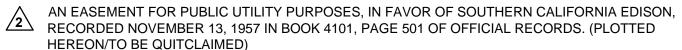


## **VICINITY MAP**

NOT TO SCALE

#### **EASEMENT NOTES:**

AN EASEMENT FOR PUBLIC UTILITY PURPOSES, IN FAVOR OF A.W. FULLER AND NELLIE FULLER, RECORED SEPTEMBER 27, 1922, IN BOOK 437 OF DEEDS, PAGE 269. (OFFSITE DOES NOT AFFECT PROPERTY)



AN EASEMENT FOR PUBLIC UTILITY PURPOSES, IN FAVOR OF SOUTHERN CALIFORNIA EDISON, RECORDED JUNE 23, 1971 IN BOOK 9689, PAGE 78 OF OFFICIAL RECORDS. (PLOTTED HEREON)

AN EASEMENT FOR INGRESS AND EGRESS PURPOSES, IN FAVOR OF PARCEL 2 OF A PARCEL MAP RECORDED SEPTEMBER 3, 1971, IN BOOK 38, PAGE 16, RECORDED NOVEMBER 29, 1971 IN BOOK 9905, PAGE 184 OF OFFICIAL RECORDS. (PLOTTED HEREON/TO BE QUITCLAIMED)

AN EASEMENT FOR INGRESS AND EGRESS PURPOSES, IN FAVOR OF PARCEL 1 OF A PARCEL MAP RECORDED OCTOBER 8, 1971, IN BOOK 39, PAGE 2. (PLOTTED HEREON/TO BE QUITCLAIMED)

#### ASSESSOR PARCEL NUMBER(S):

157-341-004, 157-341-007, 157-341-008

### **LEGAL DESCRIPTION:**

PARCEL 1 AND PARCEL 2, IN THE CITY OF HUNTINGTON BEACH, COUNTY OF ORANGE, STATE OF CALIFORNIA, AS SHOWN ON A MAP FILED IN BOOK 39, PAGE(S) 2, OF PARCEL MAPS, IN THE OFFICE OF THE COUNTY RECORDER OF ORANGE COUNTY,

PARCEL 1, IN THE CITY OF HUNTINGTON BEACH, COUNTY OF ORANGE, STATE OF CALIFORNIA, AS SHOWN ON A MAP FILED IN BOOK 38, PAGE(S) 16, OF PARCEL MAPS, RECORDS OF SAID ORANGE COUNTY, CALIFORNIA.

#### **ENGINEER:**

KWC ENGINEERS 1880 COMPTON AVENUE, SUITE 100 CORONA, CA 92881-3370 (951) 734-2130 CONTACT: BRANDON BARNETT, P.E.

#### OWNER/DEVELOPER:

OC DEVELOPMENT, LLC 1307 W 6TH STREET, STE 202 CORONA, CA 92882 (951) 893-1900 TAHIR SALIM



