

City of Huntington Beach

INTER-DEPARTMENT COMMMUNICATION

TO: Honorable Mayor and City Councilmembers

FROM: Robin Estanislau, City Clerk/Patty Esparza Assistant City Clerk

DATE: December 6, 2022

SUBJECT: SUPPLEMENTAL COMMUNICATION FOR CITY CLERK REPORT ITEM NO. 5 – ADOPT RESOLUTION NO. 2022-69 RECITING THE FACTS AND DECLARING RESULTS OF THE 11/8//2022 GENERAL MUNICIPAL ELECTION

Please find attached the final attachments that were not included when the City Council agenda packet was released:

Attachment #1 – Resolution No. 2022-69, "A Resolution of the City Council of the City of Huntington Beach, California, Reciting the Facts of the General Municipal Election Held on November 8, 2022, Declaring the Results and Such Other Matters as Provided by Law;"

Attachment #2 - PowerPoint Presentation entitled "2022 Election."

COMMUNICATION Meeting Date:

SUPPLEMENTAL

RESOLUTION NO. 2022-69

A RESOLUTION OF THE CITY COUNCIL OF THE CITY OF HUNTINGTON BEACH, CALIFORNIA, RECITING THE FACTS OF THE GENERAL MUNICIPAL ELECTION HELD ON NOVEMBER 8, 2022, DECLARING THE RESULTS AND SUCH OTHER MATTERS AS PROVIDED BY LAW

WHEREAS, a General Municipal Election was held and conducted in the City of Huntington Beach, California, on Tuesday, November 8, 2022, as required by law; and

WHEREAS, notice of the election was given in time, form and manner as provided by law; that voting precincts were properly established; that election officers were appointed and that in all respects the election was held and conducted and the votes were cast, received and canvassed and the returns made and declared in time, form and manner as required by the provisions of the Elections Code of the State of California for the holding of elections in general law cities and as required by the Huntington Beach City Charter; and

WHEREAS, the Orange County Registrar of Voters' Office canvassed the returns of the election and has certified the results to this City Council, the results are received, attached and made a part hereof as "Exhibit A".

NOW, THEREFORE, THE CITY COUNCIL OF THE CITY OF HUNTINGTON BEACH, CALIFORNIA, DOES RESOLVE, DECLARE, DETERMINE AND ORDER AS FOLLOWS:

SECTION 1. That the whole number of Election Day Vote Center ballots cast in the City was 14,718; the whole number of Vote-By-Mail ballots cast in the City was 68,198; making a total of 82,916 ballots cast in the City.

SECTION 2. That the names of persons voted for at the election for Member of the City Council are as follows:

266
305
333
155
530
788
029
502
555
903
614
325
153

Bobby Britton	4,639
Gabrielle Samiy	4,052
Amory Hanson	1,792
Jeffrey Hansler	1,774
Robert V. Reider	978

That the name of the person voted for at the election for City Attorney are as follows:

Michael E. Gates	44,691
Scott F. Field	25,537

That the measures voted upon at the election is as follows:

MEASURE L – Shall proposed Charter Amendment Measure 1 to: amend outdated phrases, syntax, dates, pronouns, titles, and procedures to clarify City processes; exempt from Section 612 replacement of existing equipment and infrastructure if it maintains its current use and does not exceed its footprint or height by more than 10% and construction of restrooms, in parks and beaches; and require the City to consider Charter reviews at least once every decade following the last review, be approved?

YES		31,246
NO	*	43,508

MEASURE M – Shall proposed Charter Amendment Measure 2 to: require City Clerks and City Treasurers to meet minimum qualifications at the time of filing candidacy; require at least four votes to fill Council vacancies and limit appointees to serve only until the next municipal election; no longer require City Attorneys to be graduates from law schools only accredited by the American Bar Association; and update City Treasurer responsibilities accordingly, be approved?

YES	29,378
NO	45,777

MEASURE N – Shall proposed Charter Amendment Measure 3 to: define the Attorney-Client relationship between City Attorney and City, designating City Council as Client; determine all legal matters to be controlled by City Council and managed by City Attorney under City Council direction; permit City Council to contract with other attorneys if the City Attorney has a conflict of interest; require City Attorney to keep all legal records and comply with requests for information, be approved?

YES	32,390
NO	41,385

MEASURE O – Shall the City adopt an Ordinance that taxes cannabis businesses up to 6% of gross receipts for retailers and up to 1% of gross receipts for all other cannabis businesses if they were to be permitted in the City; which is expected to generate an estimated \$300,000 to \$600,000 annually to fund general municipal services for Huntington Beach and will be levied

until repealed by voters?

YES	42,771
NO	35,463

SECTION 3. That the number of votes given at each precinct and the number of votes given in the City to each of the persons above named for the respective offices for which the persons were candidates are as listed in Exhibit "A" attached.

SECTION 4. The City Council does declare and determine that:

Pat Burns was elected as Member of the City Council for the full term of four years; Tony Strickland was elected as Member of the City Council for the full term of four years; Gracey Van Der Mark was elected as Member of the City Council for the full term of four years; Casey McKeon was elected as Member of the City Council for the full term of four years; and, Michael E. Gates was elected as City Attorney for the full term of four years.

That as a result of the election, a majority of voters voting on Measure L, amending the City Charter, did not vote in favor of it, and that the measure failed.

That as a result of the election, a majority of voters voting on Measure M, amending outdated phrases and procedures to clarify City processes, did not vote in favor of it, and that the measure failed.

That as a result of the election, a majority of voters voting on Measure N, defining Attorney-Client relationship between City Attorney and City Council, did not vote in favor of it, and that the measure failed.

That as a result of the election, a majority of voters voting on Measure O, establishing taxes on cannabis businesses operating with the City of Huntington Beach, did vote in favor of it, and that the measure was carried, and shall be deemed adopted 10 days after the City Council has certified the results of the General Municipal Election by Resolution.

SECTION 5. The City Clerk shall enter on the records of the City Council of the City, a statement of the result of the election, showing: (1) The whole number of votes/ballots cast in the City; (2) The names of the persons voted for; (3) For what office each person was voted for; (4) The number of votes given at each precinct to each person; (5) The total number of votes given to each person.

SECTION 6. That the City Clerk shall immediately make and deliver to each of the persons so elected a Certificate of Election signed by the City Clerk and authenticated; that the City Clerk shall also administer to each person elected the Oath of Office prescribed in the Constitution of the State of California and shall have them subscribe to it and file it in the office of the City Clerk. Each and all of the persons so elected shall then be inducted into the respective office to which they have been elected.

SECTION 7. That the City Clerk shall certify to the passage and adoption of this resolution and enter it into the book of original resolutions.

PASSED, APPROVED AND ADOPTED by the City Council of the City of Huntington Beach at a regular meeting thereof held on the 6th day of December, 2022.

Mayor

REVIEWED AND APPROVED:

APPROVED AS TO FORM:

City Manager

City Attorney

INITIATED AND APPROVED:

City Clerk

Exhibit "A" 11/08/2022 Elections Results Certified by the Orange County Registrar of Voters

EXHIBIT 'A' - RESO. 2022-69

CERTIFICATE OF REGISTRAR OF VOTERS TO RESULT OF THE CANVASS OF THE GENERAL ELECTION RETURNS

STATE OF CALIFORNIA))ss. COUNTY OF ORANGE)

I, Bob Page, Registrar of Voters of Orange County, do hereby certify the following to be a full, true and correct Statement of the Vote, consolidated with the General Election held on November 8, 2022.

CITY OF HUNTINGTON BEACH

MEMBER OF THE CITY COUNCIL

PAT BURNS	37,266
TONY STRICKLAND	36,805
GRACEY VAN DER MARK	33,833
CASEY MCKEON	33,455
GINA CLAYTON-TARVIN	21,630
JILL HARDY	20,788
KENNETH INOUYE	20,029
OSCAR D. RODRIGUEZ	18,602
BRIAN BURLEY	12,555
WILLIAM "BILLY" O'CONNELL	7,903
DAVID CLIFFORD	6,614
VERA FAIR	6,325
MIKE VOGLER	5,153
BOBBY BRITTON	4,639
GABRIELLE SAMIY	4,052
AMORY HANSON	1,792
JEFFREY HANSLER	1,774
ROBERT V. REIDER	978

VOTE CENTER BALLOTS CAST:	14,718
VOTE-BY-MAIL BALLOTS CAST:	68,198
TOTAL BALLOTS CAST:	82,916

CITY ATTORNEY

MICHAEL E. GATES	44,691
SCOTT F. FIELD	25,537
VOTE CENTER BALLOTS CAST:	14,718
VOTE-BY-MAIL BALLOTS CAST:	68,198
TOTAL BALLOTS CAST:	82,916

MEASURE L

YES	31,246
NO	43,508

MEASURE M

YES	29,378
NO	45,777

MEASURE N

YES	32,390
NO	41,385

MEASURE O

YES	42,771
NO	35,463

VOTE CENTER BALLOTS CAST:	14,718
VOTE-BY-MAIL BALLOTS CAST:	68,198
TOTAL BALLOTS CAST:	82,916

I hereby certify that the number of votes cast for each candidate and measure is as set forth above and appears in the Certified Statement of the Vote.

WITNESS my hand and Official Seal this 2nd day of December, 2022.



BOB PAGE Registrar of Voters

Orange County

CERTIFIED STATEMENT OF THE VOTES CAST

at the

GENERAL ELECTION

NOVEMBER 8, 2022

in the

County of Orange, State of California

FILED_____, 2022

SHIRLEY N. WEBER, SECRETARY OF STATE

BY _____ DEPUTY

State of California)) ss County of Orange)

I, Bob Page, Registrar of Voters of Orange County, do hereby certify that, in pursuance of the provisions of Elections Code section 15300, et seq., I did canvass the results of the votes cast in the General Election held in Orange County on November 8, 2022, for measures and contests that were submitted to the vote of the voters, and that the Statement of Votes Cast, to which this certificate is attached is full, true, and correct.

WITNESS my hand and Official Seal

THIS Znd DAY OF December, 2022 ____, REGISTRAR OF VOTERS OF



District Results Report - November 08, 2022

O-City of Huntington Beach

Page 3903

.

Vote Center Totals

vote center Totals					
			-		
				1 mar 18	
	G	Cast	(%		
	te	ů	ц н	0.0	
	list	ots	urnout (%)		
District	Rec	Ball	5	Yes	°2
Orange County	133,281	14,718	. 11.0		8.822
Orange County	133,281	14,718	11.0	5,189 5,189	8,822
47th Congressional District	133,281	14,718	11.0	5,189	8,822
36th Senate District	133,281	14,718	11.0	5,189	8,822
70th Assembly District	10,774	1,071	9.9	415	590
72nd Assembly District	122,507	13,647	11.1	4,774	8,232
1st Supervisorial District	133,281	14,718	11.0	5,189	8,822
Huntington Beach	133,281	14,718	11.0	5,189	8,822
State Board of Equalization	133,281	14,718	11.0	5,189	8,822
(4th District) County Board of Education	133,281	14,718	11.0	5,189	8,822
Trustee Area 2	133 861				
Coast Community College District	133,281	14,718	11.0	5,189	8,822
Coast Community College District Trustee Area 1	36,849	3,643	9.9	1,286	2,175
Coast Community College District Trustee Area 3	78,619	8,988	11.4	3,174	5,384
Coast Community College District Trustee Area 4	17,813	2,087	11.7	729	1,263
Fountain Valley School District	11,865	1,303	11.0	445	794
Huntington Beach City School	60,088	7,205	12.0	2,580	4,292
District Huntington Beach City School	12,517	1,444	11.5	529	854
District Trustee Area 1 Huntington Beach City School	11,731	1,326	11.3	462	799
District Trustee Area 2 Huntington Beach City School	11,747	1,523	13.0	565	871
District Trustee Area 3 Huntington Beach City School	11,895	1,352	11.4	503	795
District Trustee Area 4 Huntington Beach City School	12,197	1,560	12.8	521	973
District Trustee Area 5		0		521	975
Ocean View School District	\$5,879	5,693	10.2	1,981	3,440
Westminster School District Westminster School District	5,259	504	9.6	178	290
Trustee Area 5	5,259	504	9.6	178	290
Huntington Beach Union High School District	133,091	14,705	11.0	5,184	8,816
Los Alamitos Unified School District	190	13	6.8	5	6
Los Alamitos Unified School District Trustee Area 4	190	13	6.8	5	6
Municipal Water District Of Orange County	133,281	14,718	11.0	5,189	8,822
Municipal Water District of Orange County Div 4	133,281	14,718	11.0	5,189	8,822
Orange County Water District	133,281	14,718	11.0	5,189	8.822
Orange County Water District	133,281	14,718	11.0	5,189	8,822
Division 6 Sunset Beach Sanitary District	630	105	16.7		
Historical 2010 - 48th	133,281	14,718	11.0	41 5,189	59
Congressional District	135,201	14,710	11.0	5,169	8,822
Historical 2010 - 34th Senate District	61,825	6,283	10.2	2,176	3,802
Historical 2010 – 37th Senate District	71,456	8,435	11.8	3,013	5,020
Historical 2010 - 72nd Assembly District	65,299	6,686	10.2	2,326	4,033
Historical 2010 - 74th Assembly District	67,982	8,032	11.8	2,863	4,789
Historical 2010 - State Board of Equalization (4th District)	133,281	14,718	11.0	5,189	8,822
Historical 2010 - 2nd Supervisorial District	133,281	14,718	11.0	5,189	8,822
			1		

Cart Market				0.0	ity of Hunting	ion Bead
Vote Center Totals						
District	Registration	Ballots Cast	Turnout (%)	Yes	2	
Historical 2010 - County Board	133,281	14,718	11.0	5,189	8,822	
of Education Trustee Area 2 Vote Center Totals	133,281	14,718	11.0	5,189	8,822	

Page 3905

Vote by Mail

.

istration	ots Cast	iout (%)		
Reg	Ballo	Tur	Yes	ę
133,281	68,198	51.2	37582	26641
133,281	68,198	51.2	37582	26641
	68,198			26641
				26641
			1212 December 1	1578
				25063 26641
a series a series a				26641
			0.000	26641
133,281	68,198	51.2	37582	26641
133,281	68,198	51.2	37582	26641
36,849	18,357	49.8	10172	7049
78,619	40,245	51.2	22151	15801
17,813	9,596	53.9	5259	3791
11,865	6,363	53.6	3547	2436
60,088	31,606	52.6	17295	12564
12,517	7,123	56.9	3759	2990
11,731	6,183	52.7	3339	2460
	5,635	48.0	3261	2060
			3500	2385
			201.000	2669
		1000000000		10588
	24 St. 24 (1997)	00.000 Berg		993
		-		993 26581
190		224322		60
190	130	68.4		60
133,281	68,198	51.2	37582	26641
133,281	68,198	51.2	37582	26641
133 281	69 109		27602	
				26641 26641
			30216	20041
630	343	54.4	204	120
133,281	68,198	51.2	37582	26641
			17050	11935
		1200000		14706
				12653
				13988 26641
			0, JOL	LUMI
	133,281 133,281 133,281 133,281 133,281 133,281 133,281 133,281 133,281 133,281 133,281 1,747 11,896 12,517 11,747 11,896 12,197 55,879 5,259 5,259 133,091 190 190 133,281 133,281 133,281 133,281 133,281	B B 133,281 68,198 133,281 68,198 133,281 68,198 133,281 68,198 133,281 68,198 133,281 68,198 133,281 68,198 133,281 68,198 133,281 68,198 133,281 68,198 133,281 68,198 133,281 68,198 133,281 68,198 133,281 68,198 133,281 68,198 133,281 68,198 133,281 6,183 11,865 6,363 60,088 31,606 12,517 7,123 11,747 5,635 11,896 6,232 12,197 6,433 55,879 27,456 5,259 2,643 133,091 68,068 190 130 130 130 133,281 68,198 133,281 <td< td=""><td>B B B B 133,281 68,198 51.2 133,281 68,198 51.2 133,281 68,198 51.2 133,281 68,198 51.2 133,281 68,198 51.2 133,281 68,198 51.2 133,281 68,198 51.2 133,281 68,198 51.2 133,281 68,198 51.2 133,281 68,198 51.2 133,281 68,198 51.2 133,281 68,198 51.2 133,281 68,198 51.2 17,813 9,596 53.9 11,865 6,363 53.6 60,088 31,606 52.6 12,517 7,123 56.9 11,747 5,635 48.0 11,896 6,232 52.4 5259 2,643 50.3 5,259 2,643 50.3 5,259 2,643 50.3</td><td>b b b bP bP bP b133,28168,19851.237582133,28168,19851.237582133,28168,19851.237582133,28168,19851.237582133,28168,19851.237582133,28168,19851.237582133,28168,19851.237582133,28168,19851.237582133,28168,19851.237582133,28168,19851.237582133,28168,19851.237582133,28168,19851.237582133,28168,19851.237582133,28168,19851.237582133,28168,19851.237582133,28168,19851.23758214,6556,36353.6354760,08831,60652.61729511,7316,18352.7333911,7475,63548.0326111,8966,23252.4350012,1976,43352.734365,55792,64350.314935,2592,64350.31493133,08168,0851.237582133,28168,19851.237582133,28168,19851.237582133,28168,19851.237582133,28168,19851.237582133,28168,198</td></td<>	B B B B 133,281 68,198 51.2 133,281 68,198 51.2 133,281 68,198 51.2 133,281 68,198 51.2 133,281 68,198 51.2 133,281 68,198 51.2 133,281 68,198 51.2 133,281 68,198 51.2 133,281 68,198 51.2 133,281 68,198 51.2 133,281 68,198 51.2 133,281 68,198 51.2 133,281 68,198 51.2 17,813 9,596 53.9 11,865 6,363 53.6 60,088 31,606 52.6 12,517 7,123 56.9 11,747 5,635 48.0 11,896 6,232 52.4 5259 2,643 50.3 5,259 2,643 50.3 5,259 2,643 50.3	b b b bP bP bP b133,28168,19851.237582133,28168,19851.237582133,28168,19851.237582133,28168,19851.237582133,28168,19851.237582133,28168,19851.237582133,28168,19851.237582133,28168,19851.237582133,28168,19851.237582133,28168,19851.237582133,28168,19851.237582133,28168,19851.237582133,28168,19851.237582133,28168,19851.237582133,28168,19851.237582133,28168,19851.23758214,6556,36353.6354760,08831,60652.61729511,7316,18352.7333911,7475,63548.0326111,8966,23252.4350012,1976,43352.734365,55792,64350.314935,2592,64350.31493133,08168,0851.237582133,28168,19851.237582133,28168,19851.237582133,28168,19851.237582133,28168,19851.237582133,28168,198

District Results Report - November 08, 2022

				(0) (City of Huntin	igton Bea
Vote by Mail Totals						
District	Registration	Ballots Cast	Turnout (%)	Ŕŝ	2	
Historical 2010 - County Board of Education Trustee Area 2	133,281	68,198	51.2	37582	26641	
Vote by Mail Totals	133,281	68,198	51.2	37,582	26,641	

.

Grand Totals View View <th></th> <th></th> <th></th> <th></th> <th>(0</th> <th>- City of Hu</th> <th>ntington Beach</th>					(0	- City of Hu	ntington Beach
Drange County 133,241 82,916 622 47771 35463 Orange County 133,241 82,916 622 47771 35463 36th Senate District 133,241 82,916 622 47771 35463 36th Senate District 133,241 82,916 622 47771 35463 70th Assembly District 132,241 82,916 622 47771 35463 1x Supervisorial District 133,241 82,916 622 47771 35463 Humington Beach 133,241 82,916 622 47771 35463 County Board of Equalication 133,281 82,916 622 47771 35463 County Board of Equalication 133,281 82,916 622 47771 35463 County College 133,281 82,916 622 47771 35463 District Trates Area 1 7556 64.2 42771 35463 Coast Community College 16,92 36,811 64.6 1992 <	Grand Totals			-			
Drange County 133,241 82,916 622 47771 35463 Orange County 133,241 82,916 622 47771 35463 36th Senate District 133,241 82,916 622 47771 35463 36th Senate District 133,241 82,916 622 47771 35463 70th Assembly District 132,241 82,916 622 47771 35463 1x Supervisorial District 133,241 82,916 622 47771 35463 Humington Beach 133,241 82,916 622 47771 35463 County Board of Equalication 133,281 82,916 622 47771 35463 County Board of Equalication 133,281 82,916 622 47771 35463 County College 133,281 82,916 622 47771 35463 District Trates Area 1 7556 64.2 42771 35463 Coast Community College 16,92 36,811 64.6 1992 <							
Drange County 133,241 82,916 622 47771 35463 Orange County 133,241 82,916 622 47771 35463 36th Senate District 133,241 82,916 622 47771 35463 36th Senate District 133,241 82,916 622 47771 35463 70th Assembly District 132,241 82,916 622 47771 35463 1x Supervisorial District 133,241 82,916 622 47771 35463 Humington Beach 133,241 82,916 622 47771 35463 County Board of Equalication 133,281 82,916 622 47771 35463 County Board of Equalication 133,281 82,916 622 47771 35463 County College 133,281 82,916 622 47771 35463 District Trates Area 1 7556 64.2 42771 35463 Coast Community College 16,92 36,811 64.6 1992 <					1.2		
Drange County 133,241 82,916 622 47771 35463 Orange County 133,241 82,916 622 47771 35463 36th Senate District 133,241 82,916 622 47771 35463 36th Senate District 133,241 82,916 622 47771 35463 70th Assembly District 132,241 82,916 622 47771 35463 1x Supervisorial District 133,241 82,916 622 47771 35463 Humington Beach 133,241 82,916 622 47771 35463 County Board of Equalication 133,281 82,916 622 47771 35463 County Board of Equalication 133,281 82,916 622 47771 35463 County College 133,281 82,916 622 47771 35463 District Trates Area 1 7556 64.2 42771 35463 Coast Community College 16,92 36,811 64.6 1992 <							
Drange County 133,241 82,916 622 47771 35463 Orange County 133,241 82,916 622 47771 35463 36th Senate District 133,241 82,916 622 47771 35463 36th Senate District 133,241 82,916 622 47771 35463 70th Assembly District 132,241 82,916 622 47771 35463 1x Supervisorial District 133,241 82,916 622 47771 35463 Humington Beach 133,241 82,916 622 47771 35463 County Board of Equalication 133,281 82,916 622 47771 35463 County Board of Equalication 133,281 82,916 622 47771 35463 County College 133,281 82,916 622 47771 35463 District Trates Area 1 7556 64.2 42771 35463 Coast Community College 16,92 36,811 64.6 1992 <		ation	Cast	t (%)			
Drange County 133,241 82,916 622 47771 35463 Orange County 133,241 82,916 622 47771 35463 36th Senate District 133,241 82,916 622 47771 35463 36th Senate District 133,241 82,916 622 47771 35463 70th Assembly District 132,241 82,916 622 47771 35463 1x Supervisorial District 133,241 82,916 622 47771 35463 Humington Beach 133,241 82,916 622 47771 35463 County Board of Equalication 133,281 82,916 622 47771 35463 County Board of Equalication 133,281 82,916 622 47771 35463 County College 133,281 82,916 622 47771 35463 District Trates Area 1 7556 64.2 42771 35463 Coast Community College 16,92 36,811 64.6 1992 <		egistr	allots	nom	x	0	
Orange Compy 133,281 82,916 6.22 42771 35463 ATh Congressional District 133,281 82,916 622 42771 35463 Oth Assembly District 137,281 82,916 622 42771 35463 Toth Assembly District 137,281 82,916 622 42771 35463 Last Board of Equalization 133,281 82,916 622 42771 35463 Last Board of Equalization 133,281 82,916 622 42771 35463 Conny Board of Equalization 133,281 82,916 622 42771 35463 Conny Board of Equalization 133,281 82,916 622 42771 35463 Coast Community College 133,281 82,916 622 42771 55463 Data Community College 133,281 82,916 622 42771 55463 Data Community College 132,817 8,557 62 25252 21185 District Trustee Area 100,01 14,583				<u> </u>	ž	Ż	
47th Corgers/onal District 133,221 82,916 62.2 42771 33463 36th Semate District 133,221 82,916 62.2 42771 33463 72nd Assembly District 10,774 5,475 508 39392 33225 17 Stapervision I District 133,281 82,916 62.2 42771 35463 Hunington Beach 133,281 82,916 62.2 42771 35463 Commy David of Education 133,281 82,916 62.2 42771 35463 Control Consultor Of Education 133,281 82,916 62.2 42771 35463 Control Consultor Of Education 133,281 82,916 62.2 42771 35463 Control Consultor Of Education 133,281 82,916 62.2 42771 35463 District Trustee Area 2 0548 124277 135463 124277 135463 District Trustee Area 3 168,92 22000 597 11458 9224 District Trustee Area 3 17,813 11,685 7,665 646 19920 32209 Distru	and a second difference and a second difference of the second differenc			0.000			
36th Same Dikird: 133,281 82,916 62.2 42771 35463 70th Assembly District 10,774 5,475 508 2939 21.68 1x1 Supervisoilal District 133,281 82,916 62.2 42771 35463 1x1 Supervisoilal District 133,281 82,916 62.2 42771 35463 Const Gamma District 13,857 64.6 3992 23230 Dirict Turist Area 1 1,865 7,666 64.6 3992 23230 Dirict Turist Area 1 1,857 7,664 4288 3844 Humington Beach City School 11,747 7,158 639 31800	and the second			-304-32			
72nd Assembly District 122,507 77,441 63.2 398.32 332.95 1st Supervisorial District 133,281 82,916 62.2 42771 3546.3 State Board of Equalization 133,281 82,916 62.2 42771 3546.3 County Board of Equalization 133,281 82,916 62.2 42771 3546.3 County Board of Equalization 133,281 82,916 62.2 42771 3546.3 County Board of Equalization 133,281 82,916 62.2 42771 3546.3 District Truster Area 1 36,849 22,000 597 11458 922.4 District Truster Area 3 76.66 64.6 399.2 3230 District Truster Area 3 76.66 64.6 199.75 16.855 District Truster Area 4 11,731 7.509 64.0 380.1 325.9 District Truster Area 5 11,747 7.158 60.9 380.1 325.9 District Truster Area 5 11,747 7.158 60.9 380.2 338.9 District Truster Area 5 11,747 7				10100000410	- 2000000000000		
14 Supervisorial District 133,281 82,916 62.2 42771 35463 Humington Beach 133,281 82,916 62.2 42771 35463 State Board of Equivaliation 133,281 82,916 62.2 42771 35463 County Board of Education 133,281 82,916 62.2 42771 35463 County Board of Education 133,281 82,916 62.2 42771 35463 Coast Community College 133,281 82,916 62.2 42771 35463 Coast Community College 136,819 49,233 62.6 25223 21185 District Trustee Area 3 17,813 11,683 5.6 5988 554 District Trustee Area 3 17,813 11,865 7.666 64.0 19927 1655 District Trustee Area 3 11,2517 8.567 684 4288 3844 District Trustee Area 3 11,747 7,158 60.9 3801 3259 District Trustee Area 4 11,747 7,158 60.9 3826 2931 District Trustee Area 5	70th Assembly District	10,774	5,475	50.8	2939	2168	
Humington Beach 133,281 82,916 62.2 47771 35463 State Board of Equalization 133,281 82,916 62.2 42771 35463 County Board of Education 133,281 82,916 62.2 42771 35463 County Board of Education 133,281 82,916 62.2 42771 35463 Coast Community College 133,281 82,916 62.2 42771 35463 District Trustee Area 1 6649 22,000 59.7 11458 9224 District Trustee Area 3 76,619 49,233 62.6 25325 21185 Coast Community College 17,213 11,683 65.6 5988 5054 Houthigton Beach City School 12,517 8,567 684 4288 3844 Houthigton Beach City School 11,717 7,158 60.9 382.6 2931 District Truste Area 3 Humington Beach City School 11,747 7,158 60.9 382.6 2931 District Truste Area 3 Humington Beach City School 12,197 7,993 655 3957 3642	5				39832	33295	
State Board of Equalization 133,281 82,916 6.22 42771 35463 (Hh District) 133,281 82,916 6.22 42771 35463 Coast Community College 133,281 82,916 6.22 42771 35463 District Trustee Area 2 Coast Community College 36,849 22,000 59.7 11458 9224 District Trustee Area 3 78,619 49,233 62.6 25325 21185 Ocast Community College 17,813 11,683 65.6 5988 5054 District Trustee Area 3 17,813 11,683 65.6 3992 3230 Humington Beach City School 12,517 8,567 64.4 19875 16856 District Trustee Area 3 11,741 7,158 60.9 3801 3259 District Trustee Area 3 11,747 7,158 60.9 3826 2931 District Trustee Area 3 11,747 7,158 60.9 3826 2931 District Trustee Area 3 11,747 7,593 655 3957 3642 District Trustee Area 3 <td>and shared from more a state of the</td> <td></td> <td></td> <td>1.000</td> <td></td> <td></td> <td></td>	and shared from more a state of the			1.000			
(4h. bi:kia) 33,281 82,916 62.2 42771 35463 Truste Area 2 33,281 82,916 62.2 42771 35463 Distict 133,281 82,916 62.2 42771 35463 Osst Community College 36,849 22,000 597 11458 9224 Distict Truste Area 1 Cosst Community College 76,619 49,233 62.6 253225 21185 Distict Truste Area 3 Cosst Community College 17,813 11,683 65.6 5988 5054 Distict Truste Area 3 60,088 38,811 64.6 19875 16856 Distict Truste Area 3 11,731 7,509 64.0 3801 3259 Distict Truste Area 3 11,747 7,158 603 3180 3180 Distict Truste Area 3 11,896 7,584 638 4003 3180 Distict Truste Area 4 11,896 7,584 638 1671 1283 Huntington Beach City School 11,747 7,158 639 1671 1283 Usitict Truste Area 4	and a star and the second			1000000	100000000000		
Truste Area 2 Annu Strate Annu Strate Cosat Community College 133,281 82,916 62.2 42771 35463 District Cosat Community College 36,849 22,000 597 11458 9224 District Truste Area 1 Cosat Community College 76,619 49,223 62.6 253225 21185 District Truste Area 3 Cosat Community College 17,813 11,683 65.6 5988 5054 District Truste Area 4 Fountain Valley School District 11,865 7,666 64.6 3992 3220 Huntington Beach City School 12,517 8,567 68.4 4288 38.44 District 11,731 7,509 64.0 380.1 3259 District Trustee Area 3 11,747 7,158 60.9 3826 2931 District Trustee Area 3 11,747 7,158 63.8 4003 3180 District Trustee Area 4 100 14,747 7,858 1671 1283 District Trustee Area 4	(4th District)						
District Source Sourc	Trustee Area 2		50 meteral 1945		2 D. 2000 F		
District Trustee Area 1 Cost Community College 78,619 49,233 62.6 25325 21185 Cost Community College 17,813 11,683 65.6 598.8 5054 District Trustee Area 3 Cost Community College 17,813 11,683 65.6 598.8 5054 Pountain Valley School District 11,865 7,666 64.6 3992 3230 Huntington Beach City School 12,517 8,567 68.4 428.8 3844 District Trustee Area 3 District Trustee Area 3 3259 3101 3259 District Trustee Area 3 11,747 7,158 60.9 3826 2931 District Trustee Area 3 11,747 7,158 63.8 4003 3180 District Trustee Area 4 1401ngton Beach City School 12,197 7,993 65.5 3957 3642 District Trustee Area 5 12,197 7,993 65.5 3957 3642 District Trustee Area 5 12,197 7,993 17159 14028 Westminster School District 52,59 3,147 59.8 1671 12	District			0.00000000	1000		
District Trustee Area 3 Coast Community College 17,813 11,683 65.6 5988 5054 District Trustee Area 4 17,813 11,685 7,666 64.6 3992 3230 Hunnington Beach City School 60,088 38,811 64.6 19875 16856 District Trustee Area 1 11,731 7,509 64.0 3801 3259 District Trustee Area 2 11,747 7,158 60.9 3826 2931 District Trustee Area 3 11,747 7,158 60.9 3826 2931 District Trustee Area 3 11,747 7,158 60.9 3826 2931 District Trustee Area 3 11,747 7,158 60.9 3826 2931 District Trustee Area 3 11,896 7,584 63.8 4003 3180 District Trustee Area 5 12,197 7,993 65.5 3957 3642 Occean View School District 5,259 3,147 59.8 1671 1283 Westminster School District 5,259 3,147 59.8 1671 1283 <tr< td=""><td>District Trustee Area 1</td><td></td><td></td><td></td><td></td><td></td><td></td></tr<>	District Trustee Area 1						
District Trustee Area 4 Fountain Valley School District 11,865 7,666 64.6 3992 3230 Hunlington Beach City School 60,088 38,811 64.6 19875 16856 District Trustee Area 1 11,731 7,509 64.0 3801 3259 District Trustee Area 2 11,747 7,158 60.9 3826 2931 Hunnington Beach City School 11,747 7,158 60.9 3826 2931 District Trustee Area 3 Hunnington Beach City School 12,197 7,993 65.5 3957 3642 District Trustee Area 3 Hunnington Beach City School 12,197 7,993 65.5 3957 3642 District Trustee Area 4 Hunnington Beach City School 12,197 7,993 65.5 3957 3642 District Trustee Area 5 10 12,197 7,993 65.5 3957 3642 District Trustee Area 5 12,197 7,993 65.5 3957 3642 District Trustee Area 5 130,01 82,773 62.2 42697 35397 School District	District Trustee Area 3				10000		
Huntington Beach City School 60,088 38,811 64.6 19875 16856 District Huntington Beach City School 12,517 8,567 68.4 4268 3844 Huntington Beach City School 11,731 7,509 64.0 3801 3259 District Trustee Area 1 7,158 60.9 3826 2931 Huntington Beach City School 11,896 7,584 63.8 4003 3180 District Trustee Area 3 1 7,993 65.5 3957 3642 Occean View School District 52,59 3,147 59.8 1671 1283 Westminister School District 5,259 3,147 59.8 1671 1283 Westminister School District 5,259 3,147 59.8 1671 1283 Huntington Beach Union High 133,091 82,773 62.2 42697 35397 School District 190 143 75.3 74 66 District Trustee Area 4 190 143 75.3 74 66 Orange County Water District Of 133,281	District Trustee Area 4			0000400	201000		
District Hunlington Beach City School 12,517 8,567 68.4 4288 3844 Hunlington Beach City School 11,731 7,509 64.0 3801 3259 District Trustee Area 2 11,747 7,158 60.9 3826 2931 Hunlington Beach City School 11,896 7,584 63.8 4003 3180 District Trustee Area 3 Hunlington Beach City School 12,197 7,993 65.5 3957 3642 District Trustee Area 5 0cean View School District 52,59 3,147 59.8 1671 1283 Westminister School District 5,259 3,147 59.8 1671 1283 Westminister School District 5,259 3,147 59.8 1671 1283 Hunlington Beach Union High 133,091 82,773 62.2 42697 35397 Cohool District 133,281 82,916 62.2 42771 35463 Orange County Water District of Color 133,281 82,916 62.2 42771 35							
District Trustee Area 1 Huntington Beach City School 11,731 7,509 64.0 3801 3259 Huntington Beach City School 11,747 7,158 60.9 3826 2931 District Trustee Area 3 Huntington Beach City School 11,896 7,584 63.8 4003 3180 District Trustee Area 3 Huntington Beach City School 12,197 7,993 65.5 3957 3642 District Trustee Area 4 Huntington Beach City School 12,197 7,993 65.5 3957 3642 Westminster School District 5,259 3,147 59.8 1671 1283 Westminster School District 130,01 82,773 62.2 42697 35397 School District 133,281 82,916 62.2 42771 35463 Orange County	District				20.000.0004		
District Trustee Area 2 Huntington Beach City School 11,747 7,158 60.9 38226 2931 District Trustee Area 3 Huntington Beach City School 11,896 7,584 63.8 4003 3180 District Trustee Area 4 Huntington Beach City School 12,197 7,993 65.5 3957 3642 Ocean View School District 5,879 33,149 59.3 17159 14028 Westminster School District 5,259 3,147 59.8 1671 1283 Trustee Area 5 Ocean View School District 5,259 3,147 59.8 1671 1283 Trustee Area 5 Trustee Area 5 School District 5,259 3,147 59.8 1671 1283 Trustee Area 5 School District 5,259 3,147 59.8 1671 1283 Trustee Area 5 School District 133,091 82,773 62.2 42697 35397 School District 01 133,091 82,773 62.2 42697 35397 School District 01 133,281 82,916 62.2 42771 35463 Orange County Municipal Water District 01 133,281 82,916 62.2 42771 35463 Orange County Water District 133,281 82,916 62.2 42771 35463 Orange County District 630 448 71.1 245 179 Historical 2010 - 34th Senate 61,825 37,136 601 19226 15737 District Historical 2010 - 34th Senate 61,825 37,136 601 19226 15737 District Historical 2010 - 74th 67,982 43,713 64.3 2548 18777 Assembly District Historical 2010 - 74th 67,982 43,713 64.3 2548 18777 Assembly District Historical 2010 - 74th 67,982 43,713 64.3 2548 18777 Assembly District Historical 2010 - 74th 67,982 43,713 64.2 42771 35463 Historical 2010 - 74th 74,714,714,714,714,714,71	District Trustee Area 1			200 1910	With the second s		
District Trustee Area 3 11,896 7,584 63.8 4003 3180 Huntington Beach City School 12,197 7,993 65.5 3957 3642 District Trustee Area 4 1 4003 3180 3180 Cocean View School District 55,879 33,149 59.3 17159 14028 Westminster School District 5,259 3,147 59.8 1671 1283 Trustee Area 5 7 62.2 42697 35397 School District 5,259 3,147 59.8 1671 1283 Westminster School District 5,259 3,147 59.8 1671 1283 Trustee Area 5 7 62.2 42697 35397 School District 133,091 82,773 62.2 42697 35463 Orange County 133,281 82,916 62.2 42771 35463 Orange County 133,281 82,916 62.2 42771 35463 Orange County Water District 133,281 82,916 62.2 42771 35463 Orange Count	District Trustee Area 2				1		
District Trustee Area 4 Huntington Beach City School 12,197 7,993 65.5 3957 3642 District Trustee Area 5 33,149 59.3 17159 14028 Westminister School District 5,259 3,147 59.8 1671 1283 Westminister School District 5,259 3,147 59.8 1671 1283 Huntington Beach Union High 133,091 82,773 62.2 42697 35397 School District 100 143 75.3 74 66 District Trustee Area 4 100 143 75.3 74 66 District Trustee Area 4 133,281 82,916 62.2 42771 35463 Orange County Div4 133,281 82,916 62.2 42771 35463 Orange County Water District 133,2	District Trustee Area 3						
District Trustee Area 5 33,149 59.3 17159 14028 Westminster School District 5,259 3,147 59.8 1671 1283 Westminster School District 5,259 3,147 59.8 1671 1283 Trustee Area 5 11 1283 1671 1283 Huntington Beach Union High 133,091 82,773 62.2 42697 35397 School District Los Alamitos Unified School 190 143 75.3 74 66 District Trustee Area 4 100 143 75.3 74 66 District Trustee Area 4 133,281 82,916 62.2 42771 35463 Orange County Municipal Water District of 133,281 82,916 62.2 42771 35463 Orange County Water District 133,281 82,916 62.2 42771 35463 Orange County Water District 133,281 82,916 62.2 42771 35463 Orange County Water District 133,281 82,916 62.2 42771 35463 Orange County Water District	District Trustee Area 4			10,000			
Westminster School District 5,259 3,147 59.8 1671 1283 Westminster School District 5,259 3,147 59.8 1671 1283 Huntington Beach Union High 133,091 82,773 62.2 42697 35397 School District 190 143 75.3 74 66 District 100 143 75.3 74 66 District 190 143 75.3 74 66 District 133,281 82,916 62.2 42771 35463 Orange County 133,281 82,916 62.2 42771 35463 Orange County Div 4 133,281 82,916 62.2 42771 35463 Orange County Div 4 133,281 82,916 62.2 42771 35463 Orange County Water District 133,281 82,916 62.2 42771 35463 Orange County Water District 133,281 82,916 62.2 42771 35463 Orange County Water District 133,281 82,916 62.2 42771 354	District Trustee Area 5	5-100 8 , 04, 040					
Westminster School District 5,259 3,147 59.8 1671 1283 Huntington Beach Union High 133,091 82,773 62.2 42697 35397 School District Los Alamitos Unified School 190 143 75.3 74 66 District Los Alamitos Unified School 190 143 75.3 74 66 District District 133,281 82,916 62.2 42771 35463 Orange County Municipal Water District of 133,281 82,916 62.2 42771 35463 Orange County Div 4 Orange County Div 4 0 35463 3663 3663 Orange County Div 4 133,281 82,916 62.2 42771 35463 Orange County District 133,281 82,916 62.2 42771 35463 Orange County Water District 133,281 82,916 62.2 42771 35463 Orange County Water District 133,281 82,916 62.2 42771 35463			500000000				
Huntington Beach Union High School District 133,091 82,773 62.2 42697 35397 Los Alamitos Unified School 190 143 75.3 74 66 District 190 143 75.3 74 66 District Trustee Area 4 133,281 82,916 62.2 42771 35463 Municipal Water District Of 133,281 82,916 62.2 42771 35463 Orange County Witer District 133,281 82,916 62.2 42771 35463 Orange County Water District 133,281 82,916 62.2 42771 35463 Orange County Water District 133,281 82,916 62.2 42771 35463 Orange County Water District 133,281 82,916 62.2 42771 35463 Orange County Water District 133,281 82,916 62.2 42771 35463 Sumet Beach Sanitary District 630 448 71.1 245 179 Historical 2010 - 48th 133,281 82,916 62.2 42771 35463 Cogressional District	Westminster School District			100000000			
Los Alamitos Unified School19014375.37466District19014375.37466Los Alamitos Unified School19014375.37466Otange County133,28182,91662.24277135463Municipal Water District of133,28182,91662.24277135463Orange County Div 4133,28182,91662.24277135463Orange County Water District133,28182,91662.24277135463Orange County Water District133,28182,91662.24277135463Orange County Water District63044871.1245179Historical 2010 - 48th133,28182,91662.24277135463Congressional District133,28182,91662.24277135463Congressional District133,28182,91662.24277135463Historical 2010 - 34th Senate61,82537,13660.11922615737District14545,78064.12354519726District14545,78064.12354519726District133,28182,91662.24277135463Historical 2010 - 72nd65,29939,20360.02022316686Assembly District133,28182,91662.24277135463Historical 2010 - 74th67,98243,71364.32254818777 <tr<< td=""><td>Huntington Beach Union High</td><td>133,091</td><td>82,773</td><td>62.2</td><td>42697</td><td>35397</td><td></td></tr<<>	Huntington Beach Union High	133,091	82,773	62.2	42697	35397	
Los Alamitos Unified School 190 143 75.3 74 66 District Trustee Area 4 Municipal Water District Of 133,281 82,916 62.2 42771 35463 Orange County Municipal Water District of 133,281 82,916 62.2 42771 35463 Orange County Water District 133,281 82,916 62.2 42771 35463 Orange County Water District 133,281 82,916 62.2 42771 35463 Orange County Water District 133,281 82,916 62.2 42771 35463 Orange County Water District 133,281 82,916 62.2 42771 35463 Orange County Water District 630 448 71.1 245 179 Historical 2010 - 48th 133,281 82,916 62.2 42771 35463 Congressional District 1133,281 82,916 62.2 42771 35463 District 133,281 82,916 62.2 42771 35463 Orange County Water District 61,825 37,136 60.1 19226 15737	Los Alamitos Unified School	190	143	75.3	74	66	
Municipal Water District Of 133,281 82,916 62.2 42771 35463 Orange County 133,281 82,916 62.2 42771 35463 Orange County Div 4 133,281 82,916 62.2 42771 35463 Orange County Div 4 133,281 82,916 62.2 42771 35463 Orange County Water District 133,281 82,916 62.2 42771 35463 Orange County Water District 133,281 82,916 62.2 42771 35463 Division 6 133,281 82,916 62.2 42771 35463 Sunset Beach Sanitary District 630 448 71.1 245 179 Historical 2010 - 48th 133,281 82,916 62.2 42771 35463 Congressional District 133,281 82,916 62.2 42771 35463 Historical 2010 - 37th Senate 71,455 45,780 64.1 23545 19726 District 1 82,916 64.1 23545 19726 Historical 2010 - 72nd 65,299 39,203	Los Alamitos Unified School	190	143	75.3	74	66	
Munkipal Water District of Orange County Div 4 133,281 82,916 62.2 42771 35463 Orange County Water District 133,281 82,916 62.2 42771 35463 Orange County Water District 133,281 82,916 62.2 42771 35463 Orange County Water District 133,281 82,916 62.2 42771 35463 Orange County Water District 630 448 71.1 245 179 Sunset Beach Sanitary District 630 448 71.1 245 179 Historical 2010 - 48th 133,281 82,916 62.2 42771 35463 Congressional District 133,281 82,916 62.2 42771 35463 District 133,281 82,916 62.2 42771 35463 District 133,281 82,916 61.1 19226 15737 Historical 2010 - 72nd 65,299 39,203 60.0 20223 15686 Assembly District 133,281 82,916 62.2 42771 35463 Historical 2010 - 74th 67,982 <td>Municipal Water District Of</td> <td>133,281</td> <td>82,916</td> <td>62.2</td> <td>42771</td> <td>35463</td> <td></td>	Municipal Water District Of	133,281	82,916	62.2	42771	35463	
Orange County Water District 133,281 82,916 62.2 42771 35463 Orange County Water District 133,281 82,916 62.2 42771 35463 Division 6 5 42771 35463 35463 Sunset Beach Sanitary District 630 448 71.1 245 179 Historical 2010 - 48th 133,281 82,916 62.2 42771 35463 Congressional District 133,281 82,916 62.2 42771 35463 Historical 2010 - 48th 133,281 82,916 62.2 42771 35463 Congressional District 133,281 82,916 62.2 42771 35463 Historical 2010 - 37th Senate 71,456 45,780 64.1 23545 19726 District Historical 2010 - 72nd 65,299 39,203 60.0 20223 16686 Assembly District Historical 2010 - 74th 67,982 43,713 64.3 22548 18777 Assembly District Historical 2010 - 5	Municipal Water District of	133,281	82,916	62.2	42771	35463	
Division 6 5 Sunset Beach Sanitary District 630 448 71.1 245 179 Historical 2010 - 48th 133,281 82,916 62.2 42771 35463 Congressional District 1 132,281 82,916 62.2 42771 35463 Historical 2010 - 34th Senate 61,825 37,136 60.1 19226 15737 District 1 1926 15737 19726 Historical 2010 - 37th Senate 71,456 45,780 64.1 23545 19726 Assembly District 43,713 64.3 20223 16686 Historical 2010 - 74th 67,982 43,713 64.3 22548 18777 Assembly District 4133,281 82,916 62.2 42771 35463 Historical 2010 - 51ate Board of 133,281 82,916 62.2 42771 35463	Orange County Water District			0.26261241		0.000	
Historical 2010 - 48th 133,281 82,916 62.2 42771 35463 Congressional District Historical 2010 - 34th Senate 61,825 37,136 60.1 19226 15737 District District 71,456 45,780 64.1 23545 19726 Assembly District Assembly District 65,299 39,203 60.0 20223 16686 Historical 2010 - 72nd 65,299 39,203 64.3 22548 18777 Assembly District Historical 2010 - 514te Board of 133,281 82,916 62.2 42771 35463 Historical 2010 - 2nd 133,281 82,916 62.2 42771 35463	Division 6			1.000		35463	
Congressional District District District Historical 2010 - 34th Senate 61,825 37,136 60.1 19226 15737 District Historical 2010 - 37th Senate 71,456 45,780 64.1 23545 19726 District Historical 2010 - 72nd 65,299 39,203 60.0 20223 16686 Assembly District Historical 2010 - 74th 67,982 43,713 64.3 22548 18777 Assembly District Historical 2010 - 53tel Board of 133,281 82,916 62.2 42771 35463 Historical 2010 - 2nd 133,281 82,916 62.2 42771 35463							
District 71,456 45,780 64.1 23545 19726 District Historical 2010 - 37th Senate 71,456 45,780 64.1 23545 19726 Historical 2010 - 72nd 65,299 39,203 60.0 20223 16686 Assembly District Historical 2010 - 74th 67,982 43,713 64.3 22548 18777 Assembly District Historical 2010 - State Board of 133,281 82,916 62.2 42771 35463 Historical 2010 - 2nd 133,281 82,916 62.2 42771 35463	Congressional District						
District 39,203 60.0 20223 16686 Assembly District Historical 2010 - 74th 67,982 43,713 64.3 22548 18777 Assembly District Historical 2010 - 74th 67,982 43,713 64.3 22548 18777 Historical 2010 - 74th 67,982 43,713 64.3 22548 18777 Historical 2010 - 5tate Board of 133,281 82,916 62.2 42771 35463 Historical 2010 - 2nd 133,281 82,916 62.2 42771 35463	District						
Assembly District Historical 2010 - 74th 67,982 43,713 64.3 22548 18777 Assembly District Historical 2010 - State Board of 133,281 82,916 62.2 42771 35463 Equalization (4th District) Historical 2010 - 2nd 133,281 82,916 62.2 42771 35463	District						
Assembly District Historical 2010 - State Board of 133,281 82,916 62.2 42771 35463 Equalization (4th District) Historical 2010 - 2nd 133,281 82,916 62.2 42771 35463	Assembly District				•		
Equalization (4th District) Historical 2010 - 2nd 133,281 82,916 62.2 42771 35463	Assembly District			0.940-00104			
	Equalization (4th District)				42771	35463	
		133,281	82,916	62.2	42771	35463	

District Results Report - November 08, 2022

				0-0	ity of Hunting	on Be
Grand Totals						
District	Registration	Ballots Cast	Turnout (%)	Yes	2	
Historical 2010 - County Board of Education Trustee Area 2	133,281	82,916	62.2	42771	35463	
Vote Center Totals	133,281	14,718	11.0	5,189	8,822	
Vote by Mail Totals	133,281	68,198	51.2	37,582	26,641	
Grand Totals	133,281	82,916	62.2	42,771	35,463	

District Results Report - November 08, 2022

Page 3895

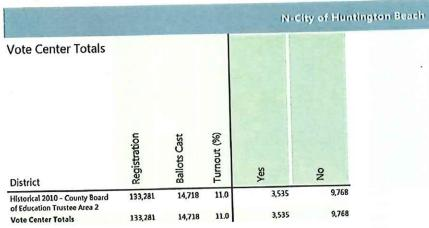
N-City of Huntington Beach

Vote Center Totals

Vote Center Totals					
	tion	ast	(%)		
	Registration	lots C	Turnout (%)		
District	Ře	Ball	5	Yes	Ŷ
Orange County	133,281	14,718	11.0	3,535	9,768
Orange County 47th Congressional District	133,281 133,281	14,718 14,718	11.0 11.0	3,535 3,535	9,768
36th Senate District	133,281	14,718	11.0	3,535	9,768 9,768
70th Assembly District	10,774	1,071	9.9	321	631
72nd Assembly District	122,507	13,647	11.1	3,214	9,137
1st Supervisorial District Huntington Beach	133,281 133,281	14,718 14,718	11.0 11.0	3,535 3,535	9,768
State Board of Equalization	133,281	14,718	11.0	3,535	9,768 9,768
(4th District) County Board of Education	133,281	14,718	11.0	3,535	9,768
Trustee Area 2 Coast Community College District	133,281	14,718	11.0	3,535	9,768
Coast Community College District Trustee Area 1	36,849	3,643	9.9	913	2,353
Coast Community College District Trustee Area 3	78,619	8,988	11.4	2,136	6,008
Coast Community College District Trustee Area 4 Fountain Valley School District	17,813	2,087	11.7	486	1,407
Huntington Beach City School	11,865 60,088	1,303 7,205	11.0 12.0	300 1,708	882 4,803
District Huntington Beach City School District Trustee Area 1	12,517	1,444	11.5	330	994
Huntington Beach City School District Trustee Area 2	11,731	1,326	11.3	322	893
Huntington Beach City School District Trustee Area 3	11,747	1,523	13.0	410	936
Huntington Beach City School District Trustee Area 4	11,895	1,352	11.4	313	904
Huntington Beach City School District Trustee Area 5	12,197	1,560	12.8	333	1,076
Ocean View School District Westminster School District	55,879 5,259	5,693 504	10.2 9.6	1,405	3,754
Westminster School District	5,259	504	9.6	122 122	317 317
Trustee Area 5 Huntington Beach Union High	133,091	14,705	11.0	3,535	9,756
School District Los Alamitos Unified School District	190	13	6.8	0	12
Los Alamitos Unified School District Trustee Area 4	190	13	6.8	0	12
Municipal Water District Of Orange County	133,281	14,718	11.0	3,535	9,768
Municipal Water District of Orange County Div 4	133,281	14,718	11.0	3,535	9,768
Orange County Water District Orange County Water District	133,281 133,281	14,718 14,718	11.0 11.0	3,535 3,535	9,768 9,768
Division 6 Sunset Beach Sanitary District	630	105	16.7	31	63
Historical 2010 - 48th Congressional District	133,281	14,718	11.0	3,535	9,768
Historical 2010 - 34th Senate District	61,825	6,283	10.2	1,530	4,150
Historical 2010 - 37th Senate District	71,456	8,435	11.8	2,005	5,618
Historical 2010 - 72nd Assembly District	65,299	6,686	10.2	1,636	4,413
Historical 2010 - 74th Assembly District	67,982	8,032	11.8	1,899	5,355
Historical 2010 - State Board of Equalization (4th District)	133,281	14,718	11.0	3,535	9,768
Historical 2010 - 2nd Supervisorial District	133,281	14,718	11.0	3,535	9,768

District Results Report - November 08, 2022

Page 3896



District Results Report - November 08, 2022 N-City of Huntington Beach

Page 3897

Vote by Mail Totals

Totals					
		a.			
	Ition	Cast	(%)		
	Registration	Sallots (Turnout (%)		
District	Rec	Ball	Tu	Yes	Ŷ
Orange County	133,281	68,198	51.2	28855	31617
Orange County	133,281	68,198	51 2	28855	31617
47th Congressional District 36th Senate District	133,281	68,198	51.2	28855	31617
70th Assembly District	133,281 10,774	68,198 4,404	51.2 40.9	28855	31617
72nd Assembly District	122,507	63,794	52.1	2065 26790	1736 29881
1st Supervisorial District	133,281	68,198	51.2	28855	31617
Huntington Beach	133,281	68,198	51.2	28855	31617
State Board of Equalization (41h District)	133,281	68,198	51.2	28855	31617
County Board of Education Trustee Area 2	133,281	68,198	51.2	28855	31617
Coast Community College District	133,281	68,198	51.2	28855	31617
Coast Community College District Trustee Area 1	36,849	18,357	49.8	7827	8379
Coast Community College District Trustee Area 3	78,619	40,245	51.2	17012	18778
Coast Community College District Trustee Area 4	17,813	9,596	53.9	4016	4460
Fountain Valley School District	11,865	6,363	53.6	2726	2871
Huntington Beach City School District	60,088	31,606	52.6	13157	15052
Huntington Beach City School District Trustee Area 1	12,517	7,123	56.9	2677	3739
Huntington Beach City School District Trustee Area 2	11,731	6,183	52.7	2614	2846
Huntington Beach City School District Trustee Area 3	11,747	5,635	48.0	2523	2472
Huntington Beach City School District Trustee Area 4	11,896	6,232	52.4	2694	2862
Huntington Beach City School District Trustee Area 5	12,197	6,433	52.7	2649	3133
Ocean View School District	55,879	27,456	49.1	11813	12382
Westminster School District Westminster School District	5,259	2,643	50.3	1111	1242
Trustee Area 5	5,259	2,643	50.3	1111	1242
Huntington Beach Union High School District	133,091	68,068	51.1	28807	31547
Los Alamitos Unified School District	190	130	68.4	48	70
Los Alamitos Unified School District Trustee Area 4	190	130	68.4	48	70
Municipal Water District Of Orange County	133,281	68,198	51.2	28855	31617
Municipal Water District of Orange County Div 4	133,281	68,198	51.2	28855	31617
Orange County Water District	133,281	68,198	51.2	28855	31617
Orange County Water District Division 6	133,281	68,198	51.2	28855	31617
Sunset Beach Sanitary District	630	343	54.4	143	147
Historical 2010 - 48th Congressional District	133,281	68,198	51.2	28855	31617
Historical 2010 - 34th Senate District	61,825	30,853	49.9	13092	14154
Historical 2010 - 37th Senate District	71,456	37,345	52.3	15763	17463
Historical 2010 - 72nd Assembly District	65,299	32,517	49.8	13780	14941
Historical 2010 - 74th Assembly District	67,982	35,681	52.5	15075	16676
Historical 2010 - State Board of Equalization (4th District)	133,281	68,198	51.2	28855	31617
Historical 2010 - 2nd Supervisorial District	133,281	68,198	51.2	28855	31617

				N-C	ity of Huntingt	ton Be
Vote by Mail Totals						
District	Registration	Ballots Cast	Turnout (%)	Yes	g	
Historical 2010 - County Board	133,281	68,198	51.2	28855	31617	
of Education Trustee Area 2 Vote by Mall Totals	133,281	68,198	51.2	28,855	31,617	

Grand Totals

Grand Totals					
				10.00	
				1.55.55	
	Б	z	(%		
	ati	പ	E E		
	istr	ots	DC		
District	Seg	gall	Turnout (%)	Yes	Ŷ
Orange County			<u>.</u>		Z
Orange County	133,281	82,916	62.2	32390	41385
47th Congressional District	133,281	82,916	62.2	32390	41385
36th Senate District	133,281 133,281	82,916	62.2	32390	41385
70th Assembly District	10,774	82,916	62.2	32390	41385
72nd Assembly District	122,507	5,475	50.8 63.2	2386	2367
1st Supervisorial District	133,281	77,441 82,916	62.2	30004	39018
Huntington Beach	133,281	82,916	62.2	32390 32390	41385
State Board of Equalization	133,281	82,916	62.2	32390	41385
(4th District)					41385
County Board of Education Trustee Area 2	133,281	82,916	62.2	32390	41385
Coast Community College District	133,281	82,916	62.2	32390	41385
Coast Community College District Trustee Area 1	36,849	22,000	59.7	8740	10732
Coast Community College	78,619	49,233	62.6	19148	24786
District Trustee Area 3 Coast Community College	17,813	11,683	65.6	4502	5867
District Trustee Area 4 Fountain Valley School District	11,865	13 1911 - 1911 - 1911 - 1911 - 1911 - 1911 - 1911 - 1911 - 1911 - 1911 - 1911 - 1911 - 1911 - 1911 - 1911 - 1911 -			
Huntington Beach City School	60,088	7,666	64.6	3026	3753
District	00,000	38,811	64.6	14865	19855
Huntington Beach City School District Trustee Area 1	12,517	8,567	68.4	3007	4733
Huntington Beach City School District Trustee Area 2	11,731	7,509	64.0	2936	3739
Huntington Beach City School	11,747	7,158	60.9	2933	3408
District Trustee Area 3 Huntington Beach City School	11,896	7,584	63.8	3007	3766
District Trustee Area 4 Huntington Beach City School	12,197	7,993	65.5	2982	4209
District Trustee Area 5		0.000	0.000	2302	4205
Ocean View School District	55,879	33,149	59.3	13218	16136
Westminster School District	5,259	3,147	59.8	1233	1559
Westminster School District Trustee Area S	5,259	3,147	59.8	1233	1559
Huntington Beach Union High School District	133,091	82,773	62.2	32342	41303
Los Alamitos Unified School	190	143	75.3	48	82
District Los Alamitos Unified School	190	142	75.3	2028	
District Trustee Area 4		143		48	82
Municipal Water District Of Orange County	133,281	82,916	62.2	32390	41385
Municipal Water District of Orange County Div 4	133,281	82,916	62.2	32390	41385
Orange County Water District	133,281	82,916	62.2	32390	41385
Orange County Water District	133,281	82,916	62.2	32390	41385
Division 6	222.21				
Sunset Beach Sanitary District	630	448	71.1	174	210
Historical 2010 - 48th Congressional District	133,281	82,916	62.2	32390	41385
Historical 2010 - 34th Senate District	61,825	37,136	60.1	14622	18304
Historical 2010 - 37th Senate	71,456	45,780	64.1	17768	23081
District Historical 2010 - 72nd	65,299	39,203	60.0	15416	19354
Assembly District Historical 2010 - 74th	67,982	43,713	64.3	16974	22031
Assembly District Historical 2010 - State Board of	133,281	82,916	62.2	32390	41385
Equalization (4th District) Historical 2010 - 2nd	133,281	82,916			
Supervisorial District	133,201	01,910	62.2	32390	41385

				N-C	ity of Hunting	<u>i</u> ten
Grand Totals		-				
	tion	ast	(%)			
District	Registration	Ballots Cast	Turnout (%)	Yes	oz	
Historical 2010 - County Board of Education Trustee Area 2	133,281	82,916	62.2	32390	41385	
Vote Center Totals	133,281	14,718	11.0	3,535	9,768	
Vote by Mall Totals	133,281	68,198	51.2	28,855	31,617	
Grand Totals	133,281	82,916	62.2	32,390	41,385	

District Results Report - November 08, 2022

M-City of Huntington Beach

Page 3887

Vote Center Totals

				E REAL	
	c		~		
•	ation	Cast	8		
	istra	ots (lumout (%	1	
District	Seg	Sallo	E	Yes	2
Orange County	133,281	14,718	11.0		
Orange County	133,281	14,718	11.0	3,523 3,523	10,029 10,029
47th Congressional District	133,281	14,718	11.0	3,523	10,029
36th Senate District	133,281	14,718	11.0	3,523	10,029
70th Assembly District	10,774	1,071	9.9	340	634
72nd Assembly District 1st Supervisorial District	122,507	13,647	11.1	3,183	9,395
Kuntington Beach	133,281 133,281	14,718 14,718	11.0 11.0	3,523	10,029
State Board of Equalization	133,281	14,718	11.0	3,523 3,523	10,029 10,029
(4th District)	81010 8 207.52			5,323	10,029
County Board of Education Trustee Area 2	133,281	14,718	11.0	3,523	10,029
Coast Community College District	133,281	14,718	11.0	3,523	10,029
Coast Community College District Trustee Area 1	36,849	3,643	9.9	928	2,413
Coast Community College District Trustee Area 3	78,619	8,988	11.4	2,150	6,136
Coast Community College District Trustee Area 4	17,813	2,087	11.7	445	1,480
Fountain Valley School District	11,865	1,303	11.0	293	916
Huntington Beach City School District	60,088	7,205	12.0	1,662	4,969
Huntington Beach City School District Trustee Area 1	12,517	1,444	11.5	335	1,010
Huntington Beach City School District Trustee Area 2	11,731	1,326	11.3	301	933
Huntington Beach City School District Trustee Area 3	11,747	1,523	13.0	398	979
Huntington Beach City School District Trustee Area 4	11,896	1,352	11.4	326	926
Huntington Beach City School District Trustee Area 5	12,197	1,560	12.8	302	1,121
Ocean View School District	55,879	5,693	10.2	1,449	3,800
Westminster School District Westminster School District	5,259	504	9.6	115	336
Trustee Area 5	5,259	504	9.6	115	336
Huntington Beach Union High School District	133,091	14,705	11.0	3,519	10,021
Los Alamitos Unified School District	190	13	6.8	4	8
Los Alamitos Unified School District Trustee Area 4	190	13	6.8	4	8
Municipal Water District Of Orange County	133,281	14,718	11.0	3,523	10,029
Municipal Water District of Orange County Div 4	133,281	14,718	11.0	3,523	10,029
Orange County Water District	133,281	14,718	11.0	3,523	10,029
Orange County Water District Division 6	133,281	14,718	11.0	3,523	10,029
Sunset Beach Sanitary District	630	105	16.7	41	58
Historical 2010 - 48th Congressional District	133,281	14,718	11.0	3,523	10,029
Historical 2010 - 34th Senate District	61,825	6,283	10.2	1,569	4,218
Historical 2010 - 37th Senate District	71,456	8,435	11.8	1,954	5,811
Historical 2010 - 72nd Assembly District	65,299	6,686	10.2	1,675	4,483
Historical 2010 - 74th Assembly District	67,982	8,032	11.8	1,848	5,546
Historical 2010 - State Board of Equalization (4th District)	133,281	14,718	11.0	3,523	10,029
Historical 2010 - 2nd Supervisorial District	133,281	14,718	11.0	3,523	10,029

District Results Report - November 08, 2022

12/02/2022 3:07 PM

				MIC	ity of Hunting	ton Breacl
Vote Center Totals						
	Registration	Ballots Cast	Turnout (%)	Yes	Q	
District		14,718	11.0	3,523	10,029	
Historical 2010 - County Board of Education Trustee Area 2 Vote Center Totals	133,281 133,281	14,718	11.0	3,523	10,029	

M-City of Huntington Beach

Vote by Mail Totals

Totals					
		â			
	tration	s Cast	Turnout (%)		
District	Regis	Ballots	Turno	Yes	Ŷ
Orange County	133,281	68,198	51.2	25855	357
Orange County	133,281	68,198	51.2	25855	357
47th Congressional District 36th Senate District	133,281	68,198	51.2	23033	357
70th Assembly District	133,281 10,774	68,198 4,404	51.2 40.9		357
72nd Assembly District	122,507	63,794	40.9	1002	19
1st Supervisorial District	133,281	68,198	51.2		337 357
Huntington Beach	133,281	68,198	51.2	25855	357
State Board of Equalization (4th District)	133,281	68,198	51.2	25855	357
County Board of Education Trustee Area 2	133,281	68,198	51.2	25855	357
Coast Community College District Coast Community College	133,281 36,849	68,198	51.2	25855	357
District Trustee Area 1 Coast Community College	78,619	18,357 40,245	49.8 51.2	7073	94
District Trustee Area 3 Coast Community College	17,813	9,596	53.9	15131 3651	213
District Trustee Area 4		10000.0	02,513	3051	50
Fountain Valley School District Huntington Beach City School District	11,865 60,088	6,363 31,606	53.6 52.6	2422 11771	32 169
Huntington Beach City School District Trustee Area 1	12,517	7,123	56.9	2352	415
Huntington Beach City School District Trustee Area 2	11,731	6,183	52.7	2328	32
Huntington Beach City School District Trustee Area 3	11,747	5,635	48.0	2227	286
Huntington Beach City School District Trustee Area 4 Huntington Beach City School	11,896	6,232	52.4	2462	320
District Trustee Area 5 Ocean View School District	12,197 55,879	6,433	52.7	2402	346
Westminster School District	5,259	27,456 2,643	49.1 50.3	10575	1408
Westminster School District	5,259	2,643	50.3	1038 1038	135
Trustee Area 5 Huntington Beach Union High School District	133,091	68,068	51.1	25806	3567
Los Alamitos Unified School District	190	130	68.4	49	7
os Alamitos Unified School District Trustee Area 4	190	130	68.4	49	7
Municipal Water District Of Drange County	133,281	68,198	51.2	25855	3574
Municipal Water District of Drange County Div 4	133,281	68,198	51.2	25855	35748
Drange County Water District Drange County Water District Division 6	133,281 133,281	68,198 68,198	51.2 51.2	25855 25855	35748 35748
unset Beach Sanitary District	630	343	54.4	151	
listorical 2010 – 48th Congressional District	133,281	68,198	51.2	25855	148 35748
listorical 2010 - 34th Senate District	61,825	30,853	49.9	11803	15962
listorical 2010 - 37th Senate Pistrict listorical 2010 - 72nd	71,456	37,345	52.3	14052	19786
ssembly District listorical 2010 - 74th	65,299	32,517	49.8	12403	16862
ssembly District listorical 2010 - State Board of	67,982 133,281	35,681 68,198	52.5 51.2	13452	18886
qualization (4th District) listorical 2010 - 2nd upervisorial District	133,281	68,198	51.2	25855	35748

				MHC	ity of Huntington	Be
Vote by Mail Totals						
District	Registration	Ballots Cast	Tumout (%)	Yes	92	
Historical 2010 - County Board	133,281	68,198	51.2	25855	35748	
of Education Trustee Area 2 Vote by Mall Totals	133,281	68,198	51.2	25,855	35,748	

Grand Totals

Grand Totals					
				Louis and	
	5	t	0		
	ati	ů	4		
	istr	SC	no		
District	feg	allo	urnout (%)	Yes	Ŷ
	<u>m</u>	8	F	×	Z
Orange County	133,281	82,916	62.2	29378	45777
Orange County	133,281	82,916	62.2	29378	45777
47th Congressional District	133,281	82,916	62.2	29378	45777
36th Senate District	133,281	82,916	62.2	29378	45777
70th Assembly District	10,774	5,475	50.8	2222	2629
72nd Assembly District	122,507	77,441	63.2	27156	43148
1st Supervisorial District	133,281	82,916	62.2	29378	45777
Huntington Beach	133,281	82,916	62.2	29378	45777
State Board of Equalization (4th District)	133,281	82,916	62.2	29378	45777
County Board of Education	133,281	82,916	62.2	29378	15.000
Trustee Area 2	,	02,510	02.6	293/8	45777
Coast Community College	133,281	82,916	62.2	29378	45777
District Coast Community College	76.940			1 21252	
District Trustee Area 1	36,849	22,000	59.7	8001	11850
Coast Community College	78,619	49,233	62.6	17281	27442
District Trustee Area 3				27201	27442
Coast Community College	17,813	11,683	65.6	4096	6485
District Trustee Area 4 Fountain Valley School District	11 945	7/11			
Huntington Beach City School	11,865	7,666	64.6	2715	4198
District	60,088	38,811	64.6	13433	21928
Huntington Beach City School	12,517	8,567	68.4	2687	5164
District Trustee Area 1				2007	5104
Huntington Beach City School District Trustee Area 2	11,731	7,509	64.0	2629	4207
Huntington Beach City School	11,747	7,158	(00		
District Trustee Area 3	11,147	7,130	60.9	2625	3844
Huntington Beach City School	11,895	7,584	63.8	2788	4132
District Trustee Area 4					1132
Huntington Beach City School District Trustee Area 5	12,197	7,993	65.5	2704	4581
Ocean View School District	55,879	33,149	59.3	12024	17000
Westminster School District	5,259	3,147	59.8	12024	17880
Westminster School District	5,259	3,147	59.8	1153	1687
Trustee Area 5	5,635	5,147	35.0	1153	1687
Huntington Beach Union High	133,091	82,773	62.2	29325	45693
School District Los Alamitos Unified School			_		
District	190	143	75.3	53	84
Los Alamitos Unified School	190	143	75.3	53	
District Trustee Area 4			15.5	33	84
Municipal Water District Of	133,281	82,916	62.2	29378	45777
Orange County Municipal Water District of	122.201				
Orange County Div 4	133,281	82,916	62.2	29378	45777
Orange County Water District	133,281	82,916	62.2	29378	46337
Orange County Water District	133,281	82.916	62.2	29378	45777
Division 6				23370	45777
Sunset Beach Sanitary District	630	448	71.1	192	206
Historical 2010 - 48th	133,281	82,916	62.2	29378	45777
Congressional District Historical 2010 - 34th Senate	61.005	27.125		2010/02/02	
District	61,825	37,136	60.1	13372	20180
Historical 2010 - 37th Senate	71,456	45,780	64.1	16006	25507
District				10000	25597
Historical 2010 - 72nd	65,299	39,203	60.0	14078	21345
Assembly District Historical 2010 - 74th	67.093	43 713			-02.002623
Assembly District	67,982	43,713	64.3	15300	24432
Historical 2010 - State Board of	133,281	82,916	62.2	29378	45777
Equalization (4th District)	22201232M				300
Historical 2010 - 2nd Supervisorial District	133,281	82,916	62.2	29378	45777
			1		

Page 3892

TOHE SAL			2	M-C	ity of Huntin	gton Beach
Grand Totals						
District	Registration	Ballots Cast	Turnout (%)	Yes	g	•
Historical 2010 - County Board of Education Trustee Area 2 Vote Center Totals	133,281 133,281	82,916 14,718 68,198	62.2 11.0 51.2	29378 3,523 25,855	45777 10,029 35,748	
Vote by Mail Totals Grand Totals	133,281 133,281	82,916	62.2	29,378	45,777	

District Results Report - November 08, 2022

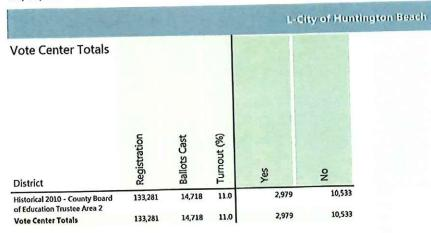
L-City of Huntington Beach

Page 3879

Vote	Center	Totals	
------	--------	--------	--

				1.000	
	с	22		1.000	
	ţi.	Cast	(%)		
	tra	S S	ţ		
21 . 31.	sigi	Ballots	urnout (%	10	
District	Re	Ba	2	Yes	N N
Orange County	133,281	14,718	11.0	2,979	10,533
Orange County	133,281	14,718	11.0	2,979	10,533
47th Congressional District	133,281	14,718	11.0	2,979	10,533
36th Senate District	133,281	14,718	11.0	2,979	10,533
70th Assembly District	10,774	1,071	9.9	263	710
72nd Assembly District	122,507	13,647	11.1	2,716	9,823
1st Supervisorial District	133,281	14,718	11.0	2,979	10,533
Huntington Beach	133,281	14,718	11.0	2,979	10,533
State Board of Equalization	133,281	14,718	11.0	2,979	10,533
(4th District) County Board of Education					
Trustee Area 2	133,281	14,718	11.0	2,979	10,533
Coast Community College	133,281	14,718	11.0	2,979	10.533
District		2 11/ 20	11.0	2,375	10,533
Coast Community College	36,849	3,643	9.9	771	2,556
District Trustee Area 1 Coast Community College	79 610				
District Trustee Area 3	78,619	8,988	11.4	1,791	6,483
Coast Community College	17,813	2.087	11.7	417	1,494
District Trustee Area 4				417	1,454
Fountain Valley School District	11,865	1,303	11.0	264	938
Huntington Beach City School District	60,088	7,205	12.0	1,429	5,186
Huntington Beach City School	10.017			WARE C	
District Trustee Area 1	12,517	1,444	11.5	270	1,073
Huntington Beach City School	11,731	1,326	11.3	247	977
District Trustee Area 2		0.000		24	377
Huntington Beach City School District Trustee Area 3	11,747	1,523	13.0	336	1,043
Huntington Beach City School	11 900	1		(232)	
District Trustee Area 4	11,896	1,352	11.4	305	940
Huntington Beach City School	12,197	1,560	12.8	271	1,153
District Trustee Area 5			10000		1,135
Ocean View School District	55,879	5,693	10.2	1,192	4,047
Westminster School District	5,259	504	9.6	92	352
Westminster School District Trustee Area 5	5,259	504	9.6	92	352
Huntington Beach Union High	133,091	14,705	11.0		Press Control of Control
School District	133,031	14,705	11.0	2,977	10,523
Los Alamitos Unified School	190	13	6.8	2	10
District				-	10
Los Alamitos Unified School District Trustee Area 4	190	13	6.8	2	10
Municipal Water District Of	133,281	14,718	11.0	2.070	
Orange County	135,001	14,710	11.0	2,979	10,533
Municipal Water District of	133,281	14,718	11.0	2,979	10,533
Orange County Div 4					201333
Orange County Water District	133,281	14,718	11.0	2,979	10,533
Orange County Water District Division 6	133,281	14,718	11.0	2,979	10,533
Sunset Beach Sanitary District	630	105	16.7		
Historical 2010 - 48th	133,281	14,718	11.0	23 2,979	74
Congressional District	0.000	,,	11.0	2,575	10,533
Historical 2010 - 34th Senate	61,825	6,283	10.2	1,272	4,496
District Historical 2010 - 37th Senate	71.154				
District	71,456	8,435	11.8	1,707	6,037
Historical 2010 - 72nd	65,299	6,686	10.2	1,363	A 770
Assembly District	00018007070			1,505	4,779
Historical 2010 - 74th	67,982	8,032	11.8	1,616	5,754
Assembly District Historical 2010 - State Board of	122 101	14.710			
Equalization (4th District)	133,281	14,718	11.0	2,979	10,533
Historical 2010 - 2nd	133,281	14,718	11.0	2,979	10 522
Supervisorial District				2,313	10,533

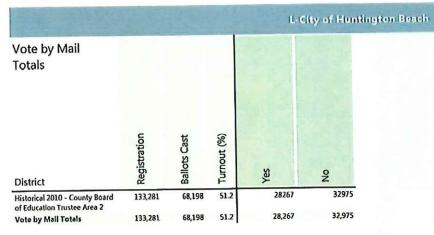
2



District Results Report - November 08, 2022

Page 3881

			1.11		-City of Hunti	ng turi bica
Vote by Mail						
Totals						
				100		
	UO	st	8			
	Registration	Ballots Cast	Turnout (%)			
	gisti	lots	DC			
District	Rec	Ball	In I	Yes	g	
Orange County	133,281	68,198	51.2	28267	32975	
Orange County	133,281	68,198	51.2	28267	32975	
47th Congressional District	133,281	68,198	51.2	28267	32975	
36th Senate District	133,281	68,198	51.2	28267	32975	
70th Assembly District	10,774	4,404	40.9	2048	1807	
72nd Assembly District 1st Supervisorial District	122,507	63,794	52.1	26219	31168	
Huntington Beach	133,281 133,281	68,198 68,198	51.2	28267	32975	
State Board of Equalization	133,281	68,198	51.2 51.2	28267 28267	32975	
(4th District)	,101	00,198	34.2	28267	32975	
County Board of Education Trustee Area 2	133,281	68,198	51.2	28267	32975	
Coast Community College District	133,281	68,198	51.2	28267	32975	
Coast Community College District Trustee Area 1	36,849	18,357	49.8	7628	8771	
Coast Community College District Trustee Area 3	78,619	40,245	51.2	16709	19524	
Coast Community College District Trustee Area 4	17,813	9,596	53.9	3930	4680	
Fountain Valley School District	11,865	6,363	53.6	2658	3016	
funtington Beach City School District	60,088	31,606	52.6	12922	15653	
funtington Beach City School District Trustee Area 1	12,517	7,123	56.9	2636	3818	
funtington Beach City School District Trustee Area 2	11,731	6,183	52.7	2596	2977	
funtington Beach City School District Trustee Area 3	11,747	5,635	48.0	2458	2615	
funtington Beach City School District Trustee Area 4	11,896	6,232	52.4	2657	2959	
luntington Beach City School District Trustee Area 5	12,197	6,433	52.7	2575	3284	
Cean View School District	55,879	27,456	49.1	11563	12953	
Vestminster School District	5,259	2,643	50.3	1081	1278	
Vestminster School District rustee Area 5	5,259	2,643	50.3	1081	1278	
luntington Beach Union High chool District	133,091	68,068	51.1	28224	32900	
os Alamitos Unified School istrict	190	130	68.4	43	75	
os Alamitos Unified School istrict Trustee Area 4	190	130	68.4	43	75	
funicipal Water District Of range County	133,281	68,198	51.2	28267	32975	
lunicipal Water District of range County Div 4	133,281	68,198	51.2	28267	32975	
range County Water District range County Water District	133,281	68,198	51.2	28267	32975	
ivision 6	133,281	68,198	51.2	28267	32975	
unset Beach Sanitary District	630	343	54.4	140	149	
istorical 2010 - 48th	133,281	68,198	51.2	28267	32975	
ongressional District Istorical 2010 - 34th Senate Istrict	61,825	30,853	49.9	12783	14791	
istorical 2010 - 37th Senate strict	71,456	37,345	52.3	15484	18184	
istorical 2010 - 72nd ssembly District	65,299	32,517	49.8	13470	15596	
storical 2010 - 74th sembly District	67,982	35,681	52.5	14797	17379	
storical 2010 - State Board of Jualization (4th District)	133,281	68,198	51.2	28267	32975	
storical 2010 - 2nd	133,281	68,198	51.2	28267		



A A A A A A A A A A A A A A A A A A A		1. 5		u	-City of Hu
Grand Totals					
				a sana	
	5	' ts	(%		
	rrati	s Cast	ut (9		
	Registration	Ballots	Turnout (%)	53	0
District				Yes	No
Drange County Drange County	133,281 133,281	82,916 82,916	62.2 62.2	31246 31246	43508 43508
7th Congressional District	133,281	82,916	62.2	31246	43508
16th Senate District	133,281	82,916	62.2	31246	43508
70th Assembly District 72nd Assembly District	10,774 122,507	5,475 77,441	50.8 63.2	2311	2517
st Supervisorial District	133,281	82,916	62.2	28935 31246	40991 43508
luntington Beach	133,281	82,915	62.2	31246	43508
tate Board of Equalization 4th District)	133,281	82,916	62.2	31246	43508
ounty Board of Education	133,281	82,916	62.2	31246	43508
rustee Area 2 ioast Community College	133,281	82,916	62.2	31246	43508
District		5900 - 55	1000000		45500
Coast Community College District Trustee Area 1	36,849	22,000	59.7	8399	11327
Coast Community College	78,619	49,233	62.6	18500	26007
District Trustee Area 3 Coast Community College	17,813	11,683	65.6	4347	6174
District Trustee Area 4 Jountain Valley School District	11 965	7000		2022	
untington Beach City School	11,865 60,088	7,666 38,811	64.6 64.6	2922 14351	3954 20839
Pistrict					
luntington Beach City School istrict Trustee Area 1	12,517	8,567	68.4	2906	4891
unlington Beach City School Istrict Trustee Area 2	11,731	7,509	64.0	2843	3954
untington Beach City School	11,747	7,158	60.9	2794	3658
District Trustee Area 3 Juntington Beach City School	11,896	7,584	63.8	2962	3899
istrict Trustee Area 4		1001		2302	2033
luntington Beach City School listrict Trustee Area 5	12,197	7,993	65.5	2846	4437
Ocean View School District	55,879	33,149	59.3	12755	17000
Vestminster School District Vestminster School District	5,259	3,147	59.8	1173	1630
rustee Area 5	5,259	3,147	59.8	1173	1630
funtington Beach Union High ichool District	133,091	82,773	62.2	31201	43423
os Alamitos Unified School	190	143	75.3	45	85
District .os Alamitos Unified School	190	143	75.3	45	85
District Trustee Area 4			1000000		
Aunicipal Water District Of Drange County	133,281	82,916	62.2	31246	43508
Aunicipal Water District of Drange County Div 4	133,281	82,916	62.2	31246	43508
Drange County Drv 4	133,281	82,916	62.2	31246	43508
Prange County Water District	133,281	82,916	62.2	31246	43508
Vivision 6 unset Beach Sanitary District	630	448	71.1	163	223
istorical 2010 - 48th	133,281	82,916	62.2	31246	43508
ongressional District listorical 2010 - 34th Senate	61,825	37,136	60.1	14055	19287
District			1000000		
listorical 2010 - 37th Senate District	71,456	45,780	64.1	17191	24221
listorical 2010 - 72nd	65,299	39,203	60.0	14833	20375
ssembly District istorical 2010 - 74th	67,982	43,713	64.3	16413	23133
ssembly District			With Genal		
listorical 2010 - State Board of qualization (4th District)	133,281	82,916	62.2	31246	43508
desirence (an eistich					

1000

				L-(C	ity of Huntington Be
Grand Totals					
District	Registration	Ballots Cast	Turnout (%)	Yes	2
Historical 2010 - County Board of Education Trustee Area 2	133,281	82,916	62.2	31246	43508
Vote Center Totals	133,281	14,718	11.0	2,979	10,533
Vote by Mall Totals	133,281	68,198	51.2	28,267	32,975
Grand Totals	133,281	82,916	62.2	31,246	43,508

-

District Results Report - November 08, 2022

Page 2885

1

CITY OF HUNTINGTON BEACH Member, City Council											
Vote Center Totals											
	Registration	s Cast	ut (%)	KENNETH INOUYE	BOBBY BRITTON	BURNS	BRIAN BURLEY	R D. RODRIGUEZ	ROBERT V. REIDER	GRACEY VAN DER MARK	MIKE VOGLER
District	Regist	Ballots Cast	Turnout (%)	KENN	BOBBY	PAT BI	BRIAN	OSCAR D.	ROBER	GRACI	MIKE
Orange County	133,281	14,718	11.0	1,586	639	9,098	2,480	1,380	147	8,598	668
Orange County	133,281	14,718	11.0	1,586	639	9,098	2,480	1,380	147	8,598	668
47th Congressional District	133,281	14,718	11.0	1,586	639	9,098	2,480	1,380	147	8,598	668
36th Senate District 70th Assembly District	133,281 10,774	14,718 1,071	11.0 9.9	1,586 105	639 81	9,098 580	2,480 202	1,380 120	147 21	8,598 526	668 61
72nd Assembly District	122,507	13,647	11.1	1,481	558	8,518	2,278	1,260	126	8,072	607
1st Supervisorial District	133,281	14,718	11.0	1,586	639	9,098	2,480	1,380	147	8,598	668
Huntington Beach	133,281	14,718	11.0	1,586	639	9,098	2,480	1,380	147	8,598	668
State Board of Equalization	133,281	14,718	11.0	1,586	639	9,098	2,480	1,380	147	8,598	668
(4th District) County Board of Education	133,281	14,718	11.0	1,586	639	9,098	2,480	1,380	147	8,598	668
Trustee Area 2 Coast Community College District	133,281	14,718	11.0	1,586	639	9,098	2,480	1,380	147	8,598	668
Coast Community College District Trustee Area 1	36,849	3,643	9.9	373	182	2,186	609	352	47	2,074	133
Coast Community College District Trustee Area 3	78,619	8,988	11.4	979	394	5,602	1,525	846	88	5,297	452
Coast Community College District Trustee Area 4	17,813	2,087	11.7	234	63	1,310	346	182	12	1,227	83
Fountain Valley School District	11,865	1,303	11.0	129	38	865	224	91	9	791	64
Huntington Beach City School District	60,088	7,205	12.0	819	328	4,468	1,202	661	63	4,241	354
Huntington Beach City School District Trustee Area 1 Huntington Beach City School	12,517 11,731	1,444 1,326	11.5 11.3	150	59	930 841	220	124	18	913	81
District Trustee Area 2 Huntington Beach City School	11,747	1,520	11.5	130	74	908	223 256	121	17	780 862	69 85
District Trustee Area 3 Huntington Beach City School	11,896	1,352	11.4	150	50	827	235	132	6	780	64
District Trustee Area 4 Huntington Beach City School	12,197	1,560	12.8	185	66	962	257	138	7	906	55
District Trustee Area 5 Ocean View School District	55,879	5,693	10.2	593	254	3,442	971	583	70	2000	222
Westminster School District	5,259	504	9.6	44	234	314	80	44	5	3,260 298	227
Westminster School District Trustee Area 5	5,259	504	9.6	44	19	314	80	44	5	298	22
Huntington Beach Union High School District	133,091	14,705	11.0	1,585	639	9,089	2,477	1,379	147	8,590	667
Los Alamitos Unified School District	190	13	6.8	1	0	9	3	1	0	8	1
Los Alamitos Unified School District Trustee Area 4	190	13	6.8	1	0	9	3	1	0	8	1
Municipal Water District Of Orange County	133,281	14,718	11.0	1,586	639	9,098	2,480	1,380	147	8,598	668
Municipal Water District of Orange County Div 4	133,281	14,718	11.0	1,586	639	9,098	2,480	1,380	147	8,598	668
Orange County Water District	133,281	14,718	11.0	1,586	639	9,098	2,480	1,380	147	8,598	668
Orange County Water District Division 6	133,281	14,718	11.0	1,586	639	9,098	2,480	1,380	147	8,598	668
Sunset Beach Sanitary District	630	105	16.7	10	6	58	22	15	2	61	3
Historical 2010 - 48th	133,281	14,718	11.0	1,586	639	9,098	2,480	1,380	147	8,598	668
Congressional District Historical 2010 - 34th Senate	61,825	6,283	10.2	649	278	3,818	1,058	633	75	3,613	251
District Historical 2010 - 37th Senate District	71,456	8,435	11.8	937	361	5,280	1,422	747	72	4,985	417
Historical 2010 - 72nd Assembly District	65,299	6,686	10.2	684	288	4,074	1,125	668	79	3,869	268
Historical 2010 - 74th Assembly District	67,982	8,032	11.8	902	351	5,024	1,355	712	68	4,729	400
Historical 2010 - State Board of Equalization (4th District)	133,281	14,718	11.0	1,586	639	9,098	2,480	1,380	147	8,598	668
Historical 2010 - 2nd Supervisorial District	133,281	14,718	11.0	1,586	639	9,098	2,480	1,380	147	8,598	668

District Results Report - November 08, 2022

Page 2886

Vote Center Totals Note Ce	CITY OF HUNTINGTON BEACH Member, City Council												
Daticit No Daticit 100	Vote Center Totals												B '
Damp Comby 1.016 L071 1.117 559 R.819 L.121 L121 L122 L121 L122 L121 L122 L121 L122 L121 L121 <thl121< th=""> L121 L121</thl121<>		DAVID CLIFFORD		WILLIAM "BILLY" O'CONNELL	GABRIELLE SAMIY	TONY STRICKLAND	CASEV MCKFON			AMORY HANSON	220	JEFFREY HANSLER	219
Conserve A.0.6 L.0.7 L.1.17 Sign Rains 1.218 L.8.2 2.00 Al9 Sinh Scengerstone A.0.6 L.0.71 L.1.17 Sin Sinh <		1,016	1,671										
arth congressional District LO16 LO11 LI17 Separational District LO16 LO11 LI17 Separational District LO16 LO17 LI17 Separational District LO16 LO11 LI17 Separational District LO16 LO11 LI17 Separational District LO16 LO17 LI17 LO16 LO16 LO17 LI17 LO16 LO16 LO17 LI17 LO16 LO17 LI17 LO16 LO17 LO17 LO17 LO16 LO17 LO17 LO17 LO17 LO17 LO17 LO17 LO17 LO17 <thlo17< th=""> LO17 LO17</thlo17<>			1,671										219
SAD. Search Dividit A.014 A.014 A.015 A.016 A.016 A.016 A.017 A.015 A.016 A.016 A.016 A.017 A.015 A.016 A.016 A.016 A.016 A.017 A.016 A.016 A.016 A.017 A.016 A.016<		1,016	1,671								270		219
Dip Dip< D		1,016									25		26
Zind Asterby Disiriat B322 L542 L500 ² B419 R218 R422 ZP0 L99 Hundrigsine Beach L016 L571 L117 S59 R419 R218 L822 ZP0 ZP0 ZP0 Kuns Board Transform L016 L571 L117 S59 R419 R218 L822 ZP0 ZP0 ZP0 Goard Source Information L016 L571 L117 S59 R419 R218 L822 ZP0	70th Assembly District	84							1,756		245		193
Ixi. Sport/solid Dialkit 0.06 1.07 1.117 227 88.09 82.28 1.882 270 210 Same Based of Fapakation 0.06 1.671 1.117 559 8.80 82.28 1.882 270 210 Comp based of fapakation 0.06 1.671 1.117 559 8.819 8.218 1.882 270 200 Comp based of fapakation 0.06 1.671 1.117 559 8.819 8.218 1.882 270 200 Control control 0.060 400 276 144 2046 1.950 410 1.882 270 410 Distric Traites Ares 3 677 588 664 370 541 5.60 412 163 131 137 Distric Traites Ares 3 139 224 147 150 1,302 1,407 942 800 181 215 230 230 231 230 231 230 231 230 231 230 231 230 231 230 231 230 231 231		932									270		219
Handlington Basch, 10,016 1,071 1,171 550 8,819 8,218 1,882 270 219 (HD Dirich) 1,061 1,071 1,117 559 8,819 8,218 1,482 270 219 (HD Dirich) 1,015 1,071 1,117 559 8,819 8,218 1,482 270 219 Cost of commonly College 200 449 276 1.04 2,041 1,845 476 66 1.02 Cost of commonly College 627 988 694 320 5,411 2,040 326 31 327 Cost of commonly College 139 244 142 55 828 774 163 188 151 Total traiter Avea Statistic 102 166 111 37 942 800 181 25 20 20 Dirich Traiter Avea Statistic 102 166 111 37 94 181 216 20 20 20 20 <td></td> <td>1,016</td> <td></td> <td></td> <td></td> <td></td> <td></td> <td></td> <td>1,882</td> <td></td> <td>270</td> <td></td> <td>219</td>		1,016							1,882		270		219
State Based of Figualization 1,016 1,017 517 6000 General point of Education 1,016 1,671 1,117 559 8,819 8,218 1,482 270 209 Control point of Education 1,016 1,671 1,117 559 8,819 8,218 1,482 270 209 Cost Community College 1,016 1,671 1,117 559 8,819 6,218 4,76 6,61 Cost Community College 1,39 224 1,47 75 1,302 1,204 282 3,4 1,22 District Traites Area 3 669 1,302 1,302 1,204 282 3,4 1,17 District Traites Area 3 1,02 1,05 5,23 8,8 7,74 1,63 1,8 1,17 District Traites Area 3 1,06 1,00 5,72 8,14 7,65 1,55 2,3 2,3 2,3 2,3 2,3 2,3 2,3 2,3 2,3 2,3 2,3	Huntington Beach	1,016							1,882		270		219
(4b) Ditricit Dit	A CONTRACTOR OF	1,016	1,671	1,117	222	0,01	.,	0,220			1000000		
Initial College LOL6 LOR1 LU17 S59 R.819 R.218 LOS2 LOS2 Decat Construction College 290 449 276 LG4 2085 L965 476 76 64. Decat Construction College 199 284 147 75 8.88 774 163 18 157 District Texter Kera A 102 55 8.88 774 163 18 157 District 1046 111 77 942 890 181 25 20 District 102 166 111 77 942 890 181 25 20 District 102 165 101 57 799 742 172 19 13 District 101 170 111 170 122 40 100 7 District 1111 170 122 40 100 <td>(4th District) County Board of Education</td> <td>1,016</td> <td>1,671</td> <td>1,117</td> <td>559</td> <td>8,8</td> <td>19</td> <td></td> <td></td> <td></td> <td></td> <td></td> <td></td>	(4th District) County Board of Education	1,016	1,671	1,117	559	8,8	19						
Diskit 250 449 276 164 2.065 3.765 7.76 6.1 Diskit Trusses Area 1 627 388 694 370 5.013 5.009 1.124 163 3.726 Diskit Trusses Area 3 139 2.24 107 75 1.310 1.204 2.83 3.8 3.81 3.72 Diskit Trusses Area 3 139 2.24 102 2.59 3.28 4.067 9.34 1.18 1.17 Diskit Trusses Area 4 102 166 1.11 37 9.42 8.90 1.81 2.5 2.8 Diskit Trusses Area 4 1.02 1.05 5.2 8.14 7.66 1.05 2.0		1,016	1,671	1,117	559	8,8	19	8,218					
District Transfer Area 1 627 988 694 320 5,611 5,009 1,114 transfer Dirkit Transfer Area 3 139 244 167 75 1,110 1,204 243 18 137 Dirkit Transfer Area 3 139 244 102 255 8,28 4,067 934 118 117 Dirkit Transfer Area 1 102 166 111 37 942 690 181 25 20 Birkit Transfer Area 1 102 165 155 28 844 756 175 23 26 Birkit Transfer Area 1 102 145 105 52 814 756 175 23 25 Dirkit Transfer Area 3 110 170 112 44 934 683 211 26 330 281 621 10 77 Dirkit Transfer Area 3 111 170 112 44 934 683 210 70 0	District	250	449	276	164	4 2,0	86	1,965					
Dirk function Dirk fun		627	988	694	32	0 5,4	31	5,049	1,124				
District number Areas 89 124 102 55 828 7/4 103 117 Hornington Beach Cry School 166 111 37 942 890 181 25 20 Humington Beach Cry School 102 166 111 37 942 890 181 25 23 Humington Beach Cry School 102 145 105 52 814 756 175 23 25 Humington Beach Cry School 102 145 101 57 759 742 172 19 13 Humington Beach Cry School 106 101 57 759 742 172 19 33 Humington Beach Cry School 111 170 112 44 934 883 211 26 33 Ocean Vere School 111 30 40 20 300 281 62 100 7 Westimister School District 34 50 40 20 </td <td></td> <td>139</td> <td>234</td> <td>147</td> <td>7</td> <td>5 1,3</td> <td>02</td> <td>1,204</td> <td></td> <td></td> <td></td> <td></td> <td></td>		139	234	147	7	5 1,3	02	1,204					
Hundlighten Back/City School 516 805 543 249 60.00 10.00 Hundlighten Back/City School 102 166 111 37 942 850 181 25 20 Hundlighten Back/City School 102 145 106 52 814 756 175 23 25 Hundlighten Back/City School 106 150 101 57 799 742 172 19 13 Hundlighten Back/City School 106 150 101 57 799 742 172 19 33 Dickit Tunker Ares 3 106 150 411 235 3300 281 62 100 7 Tutke Ares 4 100 40 20 300 281 62 100 7 Tutke Ares 5 10161 1.068 1.11 59 8.811 8.211 1.882 270 219 Dickit Tunke Ares 5 1.015 1.671 1.117 59		89	124	102									
District District 111 37 942 890 181 25 AU District Trustee Area 1 102 145 105 52 8.14 756 175 23 26 District Trustee Area 2 55 174 114 59 877 756 195 25 25 District Trustee Area 3 106 150 101 57 799 742 172 19 133 District Trustee Area 3 111 170 112 44 934 833 211 26 333 District Trustee Area 4 111 170 112 44 934 833 211 26 33 Otestrict Trustee Area 5 50 40 20 300 281 62 100 7 Trustee Area 5 505 8.811 8.211 1.822 270 209 District Trustee Area 5 1.015 1.668 3.115 559 8.819 8.218		516	805	543	24	9 4,3	366	4,067					
District Trustee Area 1 102 145 105 52 8.14 756 175 23 23 District Trustee Area 2 55 174 114 59 877 796 195 25 25 District Trustee Area 3 106 150 101 57 799 742 172 19 133 District Trustee Area 3 111 170 112 44 934 883 211 26 333 Otex New School District 377 669 431 235 3,317 3,089 723 124 60 Orean New School District 34 50 40 20 300 281 62 100 77 Westimater School District 34 50 40 20 300 281 62 100 70 0 0 70 0 0 70 70 0 0 70 70 70 70 70 70 70 <t< td=""><td>District</td><td>102</td><td>166</td><td>111</td><td>3</td><td>57 9</td><td>942</td><td>890</td><td>181</td><td></td><td>25</td><td></td><td>20</td></t<>	District	102	166	111	3	57 9	942	890	181		25		20
District Trustee Area 2 55 174 114 59 877 796 195 73 725 District Trustee Area 3 110 57 799 742 172 19 13 District Trustee Area 4 111 170 112 44 934 883 211 26 33 Oters Verso School District 377 689 431 235 3,317 3,089 723 124 60 7 Ocers Verso School District 34 50 40 20 300 281 62 100 7 Westminster School District 34 50 40 20 300 281 62 100 7 Hundington Besch Union High 1,016 1,668 1,116 559 8,811 8,211 1,882 270 219 District Trustee Area 5 1,016 1,671 1,117 559 8,819 8,218 1,882 270 219 District Trustee Area 5	District Trustee Area 1	102	145	105	5	52 1	814	756	175		23		
District Trustee Area 3 106 100 57 799 742 172 19 12 Huntington Beach (1) School 111 170 112 44 934 883 211 26 33 District Trustee Area 5 111 170 112 44 934 883 211 26 33 Orear View School District 377 689 431 235 3,317 3.089 723 124 60 Westinkiter School District 34 50 40 20 300 281 62 100 77 Westinkiter School District 34 50 40 20 300 281 62 100 70 Trustee Area 5 1.016 1.668 1.116 559 8.811 8.211 1.882 270 219 School District 1.016 1.671 1.117 559 8.819 8.218 1.882 270 219 District Trustee Area 4 1.016 </td <td>District Trustee Area 2</td> <td>95</td> <td>174</td> <td>114</td> <td>5</td> <td>59</td> <td>877</td> <td>796</td> <td>195</td> <td></td> <td>25</td> <td></td> <td>25</td>	District Trustee Area 2	95	174	114	5	59	877	796	195		25		25
Ditkict Traitee Area 4 11 170 112 44 934 883 211 26 33 District Traitee Area 5 0cean View School District 377 669 431 235 3,317 3,089 723 124 60 Westiminister School District 34 50 40 20 300 281 62 10 7 Westiminister School District 34 50 40 20 300 281 62 10 7 Hundington Beech Union High 1.016 1.668 1.116 559 8,811 8,211 1.822 270 219 School District 3 1 0 8 7 0 0 0 0 0 0 0 0 0 0 0 0 0 10 10 10 10 10 10 10 10 10 10 10 10 10 10 10 10 10 10	District Trustee Area 3	106	150	101		\$7	799	742	172		19		
District Trustee Area 5 377 689 431 235 3,317 3,089 723 124 60 Ocean View School District 34 50 40 20 300 281 62 10 7 Westminster School District 34 50 40 20 300 281 62 10 7 Trustee Area 5 1001 1,016 1,668 1,116 559 8,811 8,211 1,882 270 219 Los Anmitos Unified School 0 3 1 0 8 7 0 0 0 District Trustee Area 4 1,015 1,671 1,117 559 8,819 8,218 1,882 270 219 Orange County 1,016 1,671 1,117 559 8,819 8,218 1,882 270 219 Orange County Water District Of 1,016 1,671 1,117 559 8,819 8,218 1,882 270 219	District Trustee Area 4	111	170	112		44	934	883	211		26		
Ocean View School District 377 683 1.0 20 300 281 62 10 7 Westminster School District 34 50 40 20 300 281 62 10 7 Westminster School District 34 50 40 20 300 281 62 10 7 Westminster School District 34 50 40 20 300 281 62 10 7 Trustee Area S 1.0 8 7 0	District Trustee Area 5		600	421	2	35 3	,317	3,089	723				
Westminster School District 34 50 40 20 300 281 62 10 7 Westminster School District 34 50 00 20 300 281 62 10 7 Huntington Besch Union High 1,016 1,668 1,116 559 8,811 8,211 1,882 270 219 School District 0 3 1 0 8 7 0 0 0 District Traitee Arees 4 0 1 0 8 7 0 0 219 Municipal Water District 01 1,016 1,671 1,117 559 8,819 8,218 1,882 270 219 Orange County Water District 01 1,016 1,671 1,117 559 8,819 8,218 1,882 270 219 Orange County Water District 1,016 1,671 1,117 559 8,819 8,218 1,882 270 219 Orange County Water District </td <td>Ocean View School District</td> <td></td> <td></td> <td></td> <td></td> <td></td> <td></td> <td>281</td> <td>62</td> <td></td> <td>10</td> <td></td> <td></td>	Ocean View School District							281	62		10		
Westminister School DistrictDistrictDistrict1,0161,6681,1165598,8118,2111,882270219Hunfington Beech Union High1,0161,6681087000Uos Alamitos Unified School031087000District031087000District Trustee Ares A01,0161,6711,1175598,8198,2181,882270219Municipal Water District Of1,0161,6711,1175598,8198,2181,882270219Orange County Water District1,0161,6711,1175598,8198,2181,882270219District Of1,0161,6711,1175598,8198,2181,882270219Orange County Water District1,0161,6711,1175598,8198,2181,882270219District01,0161,6711,1175598,8198,2181,882270219District1,0161,6711,1175598,8198,2181,882270219District1,0161,6711,1175598,8198,2181,882270219District1,0161,6711,1175598,8193,44779713384 <tr <tr="">Historical 2010 - 3t</tr>			19990					281	62		10		7
Huntington Besch Unition HightLockAnnumberSchool District03108700District031087000District Trustee Area 401.0151.6711.1175598.8198.2181.882270219Municipal Water District Of1.0161.6711.1175598.8198.2181.882270219Orange County1.0161.6711.1175598.8198.2181.882270219Orange County Water District1.0161.6711.1175598.8198.2181.882270219Orange County Water District1.0161.6711.1175598.8198.2181.882270219District0.0161.6711.1175598.8198.2181.882270219District1.0161.6711.1175598.8198.2181.882270219District1.0161.6711.1175598.8198.2181.882270219District1.0161.6711.1175598.8198.2181.882270219District1.0161.6711.1175598.8198.2181.882270219District1.0161.6711.1175598.8198.2181.882270219District1.016<	Trustee Area 5			1,116	s	59 8	3,811	8,211	1,882		270		219
Los Alamitos United School031087000DistrictLos Alamitos Unified School01,6711,1175598,8198,2181,882270219Municipal Water District OI1,0161,6711,1175598,8198,2181,882270219Orange County01,6711,1175598,8198,2181,882270219Orange County Water District1,0161,6711,1175598,8198,2181,882270219Orange County Water District1,0161,6711,1175598,8198,2181,882270219District1,0161,6711,1175598,8198,2181,882270219District1,0161,6711,1175598,8198,2181,882270219District61411464531231Congressional District61,6711,1175598,8198,2181,882270219District10161,6711,1175598,8193,44779713384Historical 2010 - 34th Senate4157595122683,9453,68084414393District10161,6711,1175598,8198,2181,038127126Historical 2010 - 74th578876605 </td <td>School District</td> <td></td> <td></td> <td></td> <td></td> <td>0</td> <td>8</td> <td>7</td> <td>0</td> <td></td> <td>0</td> <td></td> <td>0</td>	School District					0	8	7	0		0		0
District Trustee Area A Municipal Water District Of Orange County1,0161,6711,1175598,8198,2181,882270219Municipal Water District Of Orange County Div A 	District			1		0	8	7	0		0		0
Municipal Water District Of Orange County Div 4L016L671L117S598,8198,218L,882270219Orange County Div 40.016L,671L,117S598,8198,218L,882270219Orange County Water District1,016L,671L,117S598,8198,218L,882270219Orange County Water District1,016L,671L,117S598,8198,218L,882270219Division 61LLLLLS598,8198,218L,882270219Sunset Beach Sanitary District6L411464S31231Congressional District1,016L,671L,117S598,8198,218L,882270219Historical 2010 - 34th Senate4157594792523,6913,44779713384DistrictHistorical 2010 - 37th Senate6019126383075,1284,7711,085137135Historical 2010 - 72nd4387955122683,9453,68084414393Historical 2010 - 74th5788766052914,8744,5381,038127126Historical 2010 - 74th5788,6198,8198,2181,882270219Historical 2010 - 74th5788,766052914,8744,5381,038	District Trustee Area 4		1,671	1,117		559 1	8,819	8,218	1,882		270		219
Hunterpart Hunterp	Orange County		1,671	1,117	e e	559	8,819	8,218	1,882		270		219
Orange County Water District 1,016 1,071 1,117 559 8,819 8,218 1,882 270 219 Orange County Water District 1,016 1,671 1,117 559 8,819 8,218 1,882 270 219 Division 6 1 11 4 64 53 12 3 1 Sunset Beach Sanitary District 6 14 11 4 64 53 12 3 1 Historical 2010 - 48th 1,016 1,671 1,117 559 8,819 8,218 1,882 270 219 Congressional District 1,016 1,671 1,117 559 8,819 8,218 1,882 270 219 Historical 2010 - 34th Senate 415 759 479 252 3,691 3,447 797 133 84 District 1 1912 638 307 5,128 4,771 1,085 137 135 Mistorical 2010 - 72nd	Orange County Div 4						8 819	8.218	1,882		270		219
Orange County Water District 1,016 1,671 1,117 555 6444 Division 6 53 12 3 1 Sunset Beach Sanitary District 6 14 11 4 64 53 12 3 1 Historical 2010 - A8th 1,016 1,671 1,117 559 8,819 8,218 1,882 270 219 Congressional District 101 3 759 479 252 3,691 3,447 797 133 84 District 1 912 638 307 5,128 4,771 1,085 137 135 District 1 912 638 307 5,128 4,771 1,085 137 135 District 1 912 638 307 5,128 4,771 1,085 137 135 District 1 1 1 268 3,945 3,680 844 143 93 His	Orange County Water District	1,016							1,882		270		219
Sunset Beach Sanitary District 6 14 11 55 8,819 8,218 1,882 270 219 Historical 2010 - 48th 1,016 1,671 1,117 559 8,819 8,218 1,882 270 219 Congressional District 1 759 479 252 3,691 3,447 797 133 84 District 1 912 638 307 5,128 4,771 1,085 137 135 District 1 912 638 307 5,128 4,771 1,085 137 135 District 1 912 638 307 5,128 4,771 1,085 137 135 Assembly District 1 1 559 3,680 844 143 93 Assembly District 1 1 1,117 559 8,819 8,218 1,038 127 126 Assembly District 1 1,671 1,117 <t< td=""><td>Orange County Water District</td><td></td><td></td><td></td><td></td><td></td><td></td><td></td><td>12</td><td></td><td>3</td><td></td><td>1</td></t<>	Orange County Water District								12		3		1
Historical 2010 - 48th 1,016 1,671 1,117 359 4440 Congressional District Historical 2010 - 34th Senate 415 759 479 252 3,691 3,447 797 133 84 District Historical 2010 - 34th Senate 601 912 638 307 5,128 4,771 1,085 137 135 District Historical 2010 - 72nd 438 795 512 268 3,945 3,680 844 143 93 Assembly District Historical 2010 - 72nd 438 795 512 268 3,945 3,680 844 143 93 Assembly District Historical 2010 - 72nd 438 795 512 268 3,945 3,680 844 143 93 Assembly District Historical 2010 - 74th 578 876 605 291 4,874 4,538 1,038 127 126 Historical 2010 - 54te Board of fequalization (4th District) 1,016 1,671 1,117 559 8,819 8,218 1,882 270 219 <t< td=""><td>Sunset Beach Sanitary District</td><td></td><td></td><td></td><td></td><td></td><td></td><td></td><td>1,882</td><td></td><td>270</td><td></td><td>219</td></t<>	Sunset Beach Sanitary District								1,882		270		219
Congression Drafter Historical 2010 - 34th Senate 415 759 479 252 3,691 5,447 104 Historical 2010 - 34th Senate 601 912 638 307 5,128 4,771 1,085 137 135 District 1 1 638 307 5,128 4,771 1,085 137 135 District 1 1 638 307 5,128 4,771 1,085 137 135 District 1 1 638 307 5,128 4,771 1,085 137 135 Mistorical 2010 - 72nd 438 795 512 268 3,945 3,680 844 143 93 Assembly District 1 1 605 291 4,874 4,538 1,038 127 126 Assembly District 1 1,671 1,117 559 8,819 8,218 1,882 270 219 Historical 2010 - 2nd 1,016 1,671 1,117 559 8,819 8,218 1,882 270 21	Historical 2010 - 48th	1,016	1,671	1,11	-		0.000		797		133		84
District 601 912 638 307 9,124 9,124 District District 1 1 638 307 9,124 9,125 9,124 9,125 9,124	Historical 2010 - 34th Senate	415			τ. Λ								135
Historical 2010 - 72nd 438 795 512 268 5,473 1000 Assembly District 1,038 127 126 Assembly District 1,038 127 126 Assembly District 1,038 127 126 Assembly District 1,038 127 126 Historical 2010 - 74th 578 876 605 291 4,874 4,538 1,882 270 219 Equalization (4th District) 1,016 1,671 1,117 559 8,819 8,218 1,882 270 219 Historical 2010 - 2nd 1,016 1,671 1,117 559 8,819 8,218 1,882 270 219	Historical 2010 - 37th Senate										143		93
Historical 2010 - 74th 578 876 605 291 4,074 402 Assembly District Assembly District 1,016 1,671 1,117 559 8,819 8,218 1,882 270 219 Historical 2010 - State Board of Equalization (4th District) 1,016 1,671 1,117 559 8,819 8,218 1,882 270 219	Historical 2010 - 72nd										127		126
Historical 2010 - State Board of 1,016 1,671 1,117 555 0,015 1,005	Historical 2010 - 74th Assembly District										270		219
Historical 2010 - 2nd 1,016 1,011 1,011	Historical 2010 - State Board of										270		219
	Historical 2010 - 2nd	1,016	1,6/1	1,11				67° -					

Page 2887

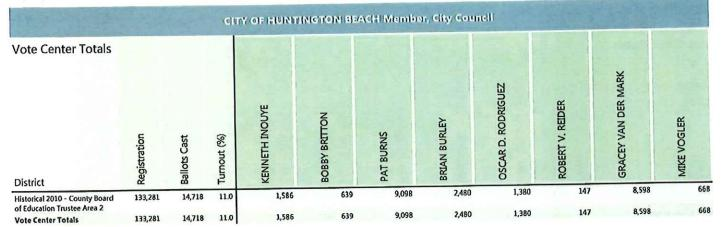
CITY OF HUNTINGTON BEACH Momber, City Council

Vote Center Totals

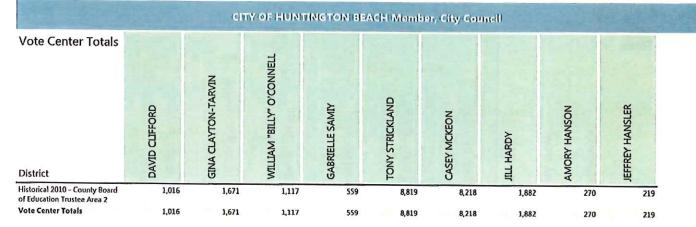
District	VERA FAIR
Orange County	832
Orange County	832
47th Congressional District	832
36th Senate District	832
70th Assembly District 72nd Assembly District	74
1st Supervisorial District	758 832
Huntington Beach	832
State Board of Equalization	832
(4th District) County Board of Education	832
Trustee Area 2 Coast Community College District	832
Coast Community College District Trustee Area 1	212
Coast Community College District Trustee Area 3	508
Coast Community College District Trustee Area 4 Fountain Valley School District	112
Huntington Beach City School	81 387
District Huntington Beach City School	587
District Trustee Area 1 Huntington Beach City School	72
District Trustee Area 2 Huntington Beach City School District Trustee Area 3	75
Huntington Beach City School District Trustee Area 4	78
Huntington Beach City School District Trustee Area S	86
Ocean View School District Westminster School District	331
Westminster School District	33
Trustee Area 5 Huntington Beach Union High	33 832
School District Los Alamitos Unified School	0
District Los Alamitos Unified School District Trustee Area 4	0
Municipal Water District Of Orange County	832
Municipal Water District of Orange County Div 4	832
Orange County Water District	832
Orange County Water District Division 6 Support Reach September Division	832
Sunset Beach Sanitary District Historical 2010 - 48th	5
Congressional District	832
Historical 2010 - 34th Senate District	362
Historical 2010 - 37th Senate District Historical 2010 - 72ed	470
Historical 2010 - 72nd Assembly District	384
Historical 2010 - 74th	448
Assembly District Historical 2010 - State Board of	011
Equalization (4th District)	832
Historical 2010 - 2nd Supervisorial District	832

District Results Report - November 08, 2022

Page 2888



District Results Report - November 08, 2022



CITY OF HUNTINGTON BEACH Member, City Council Vote Center Totals District Historical 2010 - County Board of Education Trustee Area 2 Vote Center Totals 832 Vote Center Totals

District Results Report - November 08, 2022

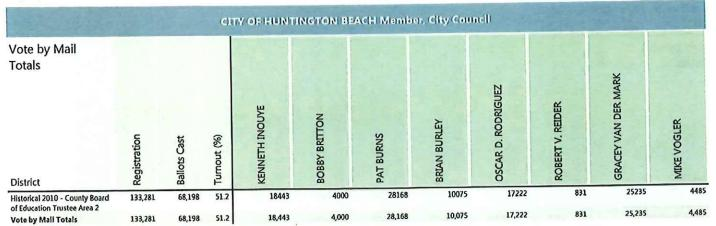
		Star St	(0)	ITY OF HUR	TINGTON B	EACH Momi	ber, City Co	mell			
Vote by Mail Totals				5.23							
	u.	کا	(9	KENNETH INOUYE	BOBBY BRITTON	Ŋ	BRIAN BURLEY	OSCAR D. RODRIGUEZ	ROBERT V. REIDER	GRACEY VAN DER MARK	LER
	trati	S	ut (9	H	Y BR	BURNS	180	R D.	RTV	EYV	NOG
District	Registration	Ballots Cast	Turnout (%)	ENN	OBB	PATB	RIAN	SCA	OBEI	RAC	MIKE VOGLER
Orange County		1.000000						-			E .
Orange County Orange County	133,281 133,281	68,198 68,198	51.2 51.2	18443 18443	4000	28168 28168	10075 10075	17222	831 831	25235 25235	4485 4485
47th Congressional District	133,281	68,198	51.2	18443	4000	28168	10075	17222	831	25235	4485
36th Senate District	133,281	68,198	51.2	18443	4000	28168	10075	17222	831	25235	4485
70th Assembly District	10,774	4,404	40.9	1100	269	1498	696	1139	83	1248	360
72nd Assembly District	122,507	63,794	52.1	17343	3731	26670	9379	16083	748	23987	4125
1st Supervisorial District	133,281	68,198	51.2	18443	4000	28168	10075	17222	831	25235	4485
Huntington Beach State Board of Equalization	133,281 133,281	68,198 68,198	51.2 51.2	18443 18443	4000	28168	10075	17222	831	25235	4485
(4th District)	133,201	00,190	21.2	18445	4000	28168	10075	17222	831	25235	4485
County Board of Education Trustee Area 2	133,281	68,198	51.2	18443	4000	28168	10075	17222	831	25235	4485
Coast Community College District Coast Community College	133,281 36,849	68,198 18,357	51.2 49.8	18443 4914	4000	28168	10075 2647	17222	831	25235	4485
District Trustee Area 1 Coast Community College	78,619	40,245	51.2	10975	2443	16818	6003	4758	232 473	6738 15056	1134 2676
District Trustee Area 3 Coast Community College District Trustee Area 4	17,813	9,596	53.9	2554	480	3921	1425	2331	126	3441	675
Fountain Valley School District	11,865	6,363	53.6	1681	341	2582	956	1543	84	2218	461
Huntington Beach City School District	60,088	31,606	52.6	8650	1854	13367	4802	7802	364	12102	2091
Huntington Beach City School District Trustee Area 1	12,517	7,123	56.9	1795	431	3465	1029	1429	71	3242	493
Huntington Beach City School District Trustee Area 2	11,731	6,183	52.7	1775	313	2518	939	1517	90	2228	434
Huntington Beach City School District Trustee Area 3 Huntington Beach City School	11,747 11,896	5,635	48.0 52.4	1569	367 349	2192 2435	948 958	1471 1764	59 68	1953 2159	400
District Trustee Area 4 Huntington Beach City School	12,197	6,433	52.7	1772	394	2757	928	1621	76	2520	387
District Trustee Area 5 Ocean View School District	55,879	27,456	49.1	7418	1667	11052	3860	7915			
Westminster School District	5,259	2,643	50.3	661	1667 127	11053 1099	3869 423	7215	339 44	9923 933	1712 213
Westminster School District Trustee Area 5	5,259	2,643	50.3	661	127	1099	423	643	44	933	213
Huntington Beach Union High School District	133,091	68,068	51.1	18410	3989	28101	10050	17203	831	25176	4477
Los Alamitos Unified School District Los Alamitos Unified School	190 190	130 130	68.4	33	11	67	25	19	0	59	8
District Trustee Area 4 Municipal Water District Of	133,281	68,198	68.4 51.2	33 18443	11 4000	67 28168	25 10075	19 17222	0 831	59 25235	8 4485
Orange County Municipal Water District of	133,281	68,198	51.2	18443	4000	28168	10075	17222	831	25235	4485
Orange County Div 4 Orange County Water District	133,281	68,198	51.2	18443	4000	28168	10075	17222	831	25235	4485
Orange County Water District Division 6	133,281	68,198	51.2	18443	4000	28168	10075	17222	831	25235	4485
Sunset Beach Sanitary District	630	343	54.4	89	22	130	50	67	6	123	29
Historical 2010 - 48th Congressional District	133,281	68,198	51.2	18443	4000	28168	10075	17222	831	25235	4485
Historical 2010 - 34th Senate District Historical 2010 - 37th Senate	61,825 71,456	30,853 37,345	49.9 52.3	8303	1835 2165	12690 15478	4354	7973	381	11383	1989
District Historical 2010 - 72nd	65,299	32,517	49.8	8634	1909	13478	5721 4625	9249 8288	450 406	13852 12042	2496 2092
Assembly District Historical 2010 - 74th Assembly District	67,982	35,681	52.5	9809	2091	14743	5450	8934	425	13193	2393
Assembly District Historical 2010 - State Board of Equalization (4th District)	133,281	68,198	51.2	18443	4000	28168	10075	17222	831	25235	4485
Historical 2010 - 2nd Supervisorial District	133,281	68,198	51.2	18443	4000	28168	10075	17222	831	25235	4485

District Results Report - November 08, 2022

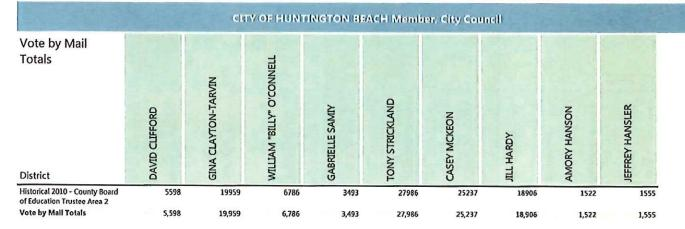
		(c) UTY (OF HUNTE	NGTON BE	XCH Mambo	ar, City Cour	asili	128 2 20	
/ote by Mail		1.1							
Totals			긢						31-10-21
		7	WILLIAM "BILLY" O'CONNELL						
		GINA CLAYTON-TARVIN	õ						
	Sec. 1	AR	.0	~	9			z	ť
	8	1-2	5.	GABRIELLE SAMIY	TONY STRICKLAND	NO		AMORY HANSON	JEFFREY HANSLER
· .	õ	õ	E	SA	S	NH NH	2	AN	AN
	E	AY	#	Щ	IR	Ş	â	I	H
1.1	0	5	AN	E	S	X	HAI	SRY	R
	DAVID CLIFFORD	A	E	BR	N	CASEY MCKEON	JILL HARDY	W	H.
District	DA	13	M	Ü	ų	0	5	A	
	5598	19959	6786	3493	27986	25237	18906	1522	1555
Drange County	5598	19959	6786	3493	27986	25237	18906	1522	1555
Drange County	5598	19959	6786	3493	27986	25237	18906	1522	1555
17th Congressional District	5598	19959	6786	3493	27986	25237	18906	1522	1555
86th Senate District	405	1368	521	345	1428	1208	1261	139	147
70th Assembly District	5193	18591	6265	3148	26558	24029	17645	1383	1408
72nd Assembly District	5598	19959	6786	3493	27986	25237	18906	1522	1555
1st Supervisorial District	5598	19959	6786	3493	27986	25237	18906	1522	1555
Huntington Beach	5598	19959	6786	3493	27986	25237	18906	1522	1555
State Board of Equalization	2228	13333	0700				1000.000		
(4th District) County Board of Education	5598	19959	6786	3493	27986	25237	18906	1522	1555
Trustee Area 2						25227	18906	1522	1555
Coast Community College	5598	19959	6786	3493	27986	25237	19309	1322	
District			1845	994	7309	6764	4906	449	423
Coast Community College	1429	5598	1845	334	1505				
District Trustee Area 1	3333	11620	3941	1981	16781	15008	11235	863	924
Coast Community College District Trustee Area 3	222							210	208
Coast Community College	836	2741	1000	518	3896	3465	2765	210	208
District Trustee Area 4			1111111		2525	2208	1770	162	139
Fountain Valley School District	528	1875	720	356	2535		8988		
Huntington Beach City School	2685	8869	3036	1501	13471	12083	8360	015	
District		1720	607	234	3583	3235	1714	88	145
Huntington Beach City School	546	1729	007	251					
District Trustee Area 1	531	1728	636	347	2455	2202	1860	150	148
Huntington Beach City School District Trustee Area 2								128	135
Huntington Beach City School	505	1672	609	323	2216	1896	1678	120	155
District Trustee Area 3					2463	2175	1875	141	140
Huntington Beach City School	548	1913	629	312	2405				
District Trustee Area 4	555	1827	555	285	2754	2575	1861	118	136
Huntington Beach City School District Trustee Area S	222	1027							
Ocean View School District	2120	8419	2728	1465	10873				
Westminster School District	251	769	291	168	1038				
Westminster School District	251	769	291	168	1038	944	724	6	5 76
Trustee Area 5							18886	5 152	1553
Huntington Beach Union High	5584	19932	6775	3490	27917	25180	10000	5 152	, 1999
School District	52100			3	69	57	20) :	2 2
Los Alamitos Unified School	14	27	11	,	0.				
District	14	27	11	3	65	57	20)	2 2
Los Alamitos Unified School District Trustee Area 4	14								2 1555
Municipal Water District Of	5598	19959	6786	3493	2798	5 25237	1890	5 152	2 1555
Orange County					0700	6 25232	1890	6 152	2 1555
Municipal Water District of	5598	19959	6786	3493	2798	5 23237	1050		
Orange County Div 4		19959	6785	3493	2798	6 25233	1890	6 152	2 1555
Orange County Water District	5598	19959	6786					6 152	2 1555
Orange County Water District	5598	14424	0100	5455	2.00				
Division 6 Sunset Beach Sanitary District	27	84	20	25	13				8 9
Historical 2010 - 48th	5598	19959	6786	3493	2798	6 2523	/ 1890	6 152	2 1555
Congressional District	2220					-		2 71	2 714
Historical 2010 - 34th Senate	2352	9332	3019	1625	5 1244	7 1142	6 823	2 /1	. /1-
District	70004633			1000	3 1553	9 1381	1 1067	4 81	0 841
Historical 2010 - 37th Senate	3246	10627	3767	1868	. 1993	1501			
District	2530	9723	3190	171	5 1319	0 1207	4 864	2 75	7 760
Historical 2010 - 72nd	2528	9123	5170						
Assembly District Historical 2010 – 74th	3070	10236	3596	5 177	8 1479	6 1316	3 1026	4 70	5 79
Historical 2010 – 74th Assembly District	3070								2 155
Historical 2010 - State Board of	5598	19959	6786	5 349	3 2798	16 2523	7 1890	16 152	100
						1000			2 155
Equalization (4th District)	5598	19959	6786	5 349	3 2798	2523	7 1890	15	[2 133

		CITY OF HUNTINGTON BEACH Member, City Council	
by Mail s			
	AIR		
	VERA FAIR		
istrict	VER		
nge County	5493		
nge County	5493		
h Congressional District h Senate District	5493 5493		
h Assembly District	437		
nd Assembly District	5056		
Supervisorial District ntington Beach	5493 5493		
te Board of Equalization	5493		
h District) unty Board of Education	5493		
stee Area 2			
t Community College ict	5493		
ast Community College	1431		
rict Trustee Area 1 st Community College	3241		
rict Trustee Area 3			
ast Community College strict Trustee Area 4	821		
Intain Valley School District	572		
tington Beach City School rict	2540		
ntington Beach City School nict Trustee Area 1	454		
ntington Beach City School	557		
trict Trustee Area 2 ntington Beach City School	465		
trict Trustee Area 3			
itington Beach City School rict Trustee Area 4	582		
ntington Beach City School	482		
rict Trustee Area 5 an View School District	2134		
tminster School District	238		
tminster School District tee Area 5	238		
tington Beach Union High	5484		
ool District Alamitos Unified School	9		
ict			
Alamitos Unified School rict Trustee Area 4	9		
nicipal Water District Of	5493		
nge County nicipal Water District of	5493		
nge County Div 4			
nge County Water District nge County Water District	5493 5493		
ision 6		8	
set Beach Sanitary District orical 2010 - 48th	15 5493		
gressional District			
orical 2010 - 34th Senate ict	2349		
orical 2010 - 37th Senate	3144		
rict orical 2010 - 72nd	2500		
bly District			
ical 2010 - 74th Ibly District	2993		
ical 2010 - State Board of	5493		
ization (4th District) rical 2010 - 2nd	5493		
isorial District			

District Results Report - November 08, 2022



District Results Report - November 08, 2022



Vote by Mail Totals District Fistorical 2010 - Compt Bradd of Education Troates Area 2 Yote by Mail Tetals

District Results Report - November 08, 2022

			CI	IV OF HUNI	INCTON BE	ACH Mamb	er, City Cou	neil			
Grand Totals						105.30	THE STREET				N 25 TO
								N		ARK	
				w		1000		OSCAR D. RODRIGUEZ	œ.,	GRACEY VAN DER MARK	
				KENNETH INOUYE	Z		~	DRIG	ROBERT V. REIDER	DEF	
	5	st	9	NI	Ĕ	S S	RLE	S	. RE	AN	SLER
	ratio	S	ti	H	K BH	BURNS	BU	R D.	ST V	۲ ۲	NOV
	Registration	Ballots Cast	Tumout (%)	NN	BOBBY BRITTON	PAT B	BRIAN BURLEY	SCAL	OBEI	AC	MIKE VOGLER
District	Re	Ba	-	N N	B	PA					And a second sec
Orange County	133,281	82,916	62.2	20029 20029	4639 4639	37266 37266	12555 12555	18602 18602	978 978	33833 33833	515
Orange County 47th Congressional District	133,281 133,281	82,916 82,916	62.2 62.2	20029	4639	37266	12555	18602	978	33833	515
36th Senate District	133,281	82,916	62.2	20029	4639	37266	12555	18602	978	33833	515
70th Assembly District	10,774	5,475	50.8	1205	350	2078	898	1259	104	1774	42
72nd Assembly District	122,507	77,441	63.2	18824	4289	35188	11657	17343	874	32059	473
1st Supervisorial District Huntington Beach	133,281 133,281	82,916 82,916	62.2 62.2	20029 20029	4639 4639	37266 37266	12555 12555	18602 18602	978 978	33833 33833	515 515
State Board of Equalization	133,281	82,916	62.2	20029	4639	37266	12555	18602	978	33833	515
(4th District)			(2.2)		1000	22266	10000	10/02	070	22022	
County Board of Education Trustee Area 2	133,281	82,916	62.2	20029	4639	37266	12555	18602	978	33833	515
Coast Community College District	133,281	82,916	62.2	20029	4639	37266	12555	18602	978	33833	515
Coast Community College District Trustee Area 1	36,849	22,000	59.7	5287	1259	9615	3256	5110	279	8812	126
Coast Community College	78,619	49,233	62.6	11954	2837	22420	7528	10979	561	20353	312
District Trustee Area 3 Coast Community College	17,813	11,683	65.6	2788	543	5231	1771	2513	138	4668	75
District Trustee Area 4 Fountain Valley School District	11,865	7,666	64.6	1810	379	3447	1180	1634	93	3009	52
Huntington Beach City School District	60,088	38,811	64.6	9469	2182	17835	6004	8463	427	16343	244
Huntington Beach City School District Trustee Area 1	12,517	8,567	68.4	1945	490	4395	1249	1553	89	4155	57
Huntington Beach City School District Trustee Area 2	11,731	7,509	64.0	1925	387	3359	1162	1638	107	3008	50
Huntington Beach City School District Trustee Area 3	11,747	7,158	60.9	1753	446	3100	1204	1617	74	2815	48
Huntington Beach City School District Trustee Area 4	11,896	7,584	63.8	1889	399	3262	1204	1896	74	2939	45
Huntington Beach City School District Trustee Area 5	12,197	7,993	65.5	1957	460	3719	1185	1759	83	3426	43
Ocean View School District	55,879	33,149	59.3	8011	1921	14495	4840	7798	409	13183	193
Westminster School District	5,259	3,147	S9.8	705	146	1413	503	687	49	1231	23
Westminster School District Trustee Area 5	5,259	3,147	59.8	705	146	· 1413	503	687	49	1231	23
Huntington Beach Union High School District	133,091	82,773	62.2	19995	4628	37190	12527	18582	978	33766	514
Los Afamitos Unified School District	190	143	75.3	34	11	76	28	20	0	67	
Los Alamitos Unified School District Trustee Area 4	190	143	75.3	34	11	76	28	20	0	67	
Municipal Water District Of Orange County	133,281	82,916	62.2	20029	4639	37266	12555	18602	978	33833	515
Municipal Water District of Orange County Div 4	133,281	82,916	62.2	20029	4639	37266	12555	18602	978	33833	515
Orange County Water District	133,281	82,916	62.2	20029	4639	37266	12555	18602	978	33833	515
Orange County Water District Division 6	133,281	82,916	62.2	20029	4639	37266	12555	18602	978	33833	515
Sunset Beach Sanitary District	630	448	71.1	99	28	188	72	82	8	184	3
Historical 2010 - 48th	133,281	82,916	62.2	20029	4639	37266	12555	18602	978	33833	515
Congressional District Historical 2010 - 34th Senate	61,825	37,136	60.1	8952	2113	16508	5412	8606	456	14996	224
District Historical 2010 - 37th Senate	71,456	45,780	64.1	11077	2526	20758	7143	9996	522	18837	291
District Historical 2010 - 72nd Accombly District	65,299	39,203	60.0	9318	2197	17499	5750	8956	485	15911	236
Assembly District Historical 2010 - 74th Assembly District	67,982	43,713	64.3	10711	2442	19767	6805	9646	493	17922	279
Assembly District Historical 2010 - State Board of Equalization (4th Dictrict)	133,281	82,916	62.2	20029	4639	37266	12555	18602	978	33833	515
Equalization (4th District) Historical 2010 - 2nd	133,281	82,915	62.2	20029	4639	37266	12555	18602	978	33833	515
Supervisorial District										t survey and the	

District Results Report - November 08, 2022

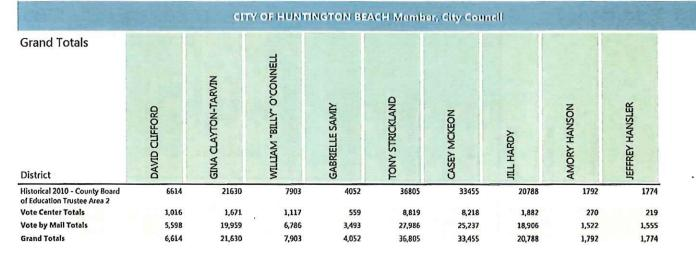
		CIT	Y OF HUNT	INGTON BE	ACH Memie	er, City Cou	nell		
Grand Totals	D EST								
			WILLIAM "BILLY" O'CONNELL						
		GINA CLAYTON-TARVIN	NO	C3 271.					
	0	-TAF	.0	2	QN	7		Z	Щ.
	DAVID CLIFFORD	NO	ILLY	GABRIELLE SAMIY	TONY STRICKLAND	CASEY MCKEON		AMORY HANSON	JEFFREY HANSLER
	E	MA	4. N	LLE	TRIC	MCk	RDY	хну	ΥH
	ę	ACI	TIAN	BRIE	NY S	SEY	IILL HARDY	IOR	FRE
District	DAU	BIN	MIL	GAI	TOI	ð	T	AN	Ë
Drange County	6614	21630	7903	4052	36805	33455	20788	1792	1774
Prange County	6614	21630 21630	7903 7903	4052 4052	36805 36805	33455 33455	20788 20788	1792 1792	1774 1774
7th Congressional District 6th Senate District	6614 6614	21630	7903	4052	36805	33455	20788	1792	1774
0th Assembly District	489	1497	622	408	1963	1688	1387	164	173
2nd Assembly District	6125	20133	7281 7903	3644 4052	34842 36805	31767 33455	19401 20788	1628 1792	1601 1774
st Supervisorial District luntington Beach	6614 6614	21630 21630	7903	4052	36805	33455	20788	1792	1774
itate Board of Equalization	6614	21630	7903	4052	36805	33455	20788	1792	1774
4th District) County Board of Education	6614	21630	7903	4052	36805	33455	20788	1792	1774
Trustee Area 2					36805	33455	20788	1792	1774
Coast Community College District	6614	21630	7903	4052	20003				100 Hotel (100 Hotel)
Coast Community College	1679	6047	2121	1158	9395	8729	5382	525	484
District Trustee Area 1 Coast Community College	3960	12608	4635	2301	22212	20057	12359	1026	1050
District Trustee Area 3	975	2975	1147	593	5198	4669	3047	241	240
Coast Community College District Trustee Area 4	575						1022	180	154
Fountain Valley School District	617	1999	822 3579	411 1750	3363 17837	2982 16150	1933 9922	743	821
Huntington Beach City School District	3201	9674	5575	1750					100
Huntington Beach City School	648	1895	718	271	4525	4125	1895	113	165
District Trustee Area 1 Huntington Beach City School	633	1873	741	399	3269	2958	2035	173	174
District Trustee Area 2	600	1846	723	382	3093	2692	1873	153	160
Huntington Beach City School District Trustee Area 3	000					2017	2047	160	153
Huntington Beach City School District Trustee Area 4	654	2063	730	369	3262	2917	2047		
Huntington Beach City School	666	1997	667	329	3688	3458	2072	144	169
District Trustee Area 5 Ocean View School District	2497	9108	3159	1700	14190	13034	8127	791	714
Westminster School District	285	819	331	188				76	
Westminster School District	285	819	331	188	1338	1225	786	76	83
Trustee Area 5 Huntington Beach Union High	6600	21600	7891	4049	36728	33391	20768	1790	1772
School District Los Alamitos Unified School	14	30	12	3	77	64	20	2	2
District					77	64	20	2	2
Los Alamitos Unified School District Trustee Area 4	14	30	12	3	"	04			
Municipal Water District Of	6614	21630	7903	4052	36805	33455	20788	1792	1774
Orange County Municipal Water District of	6614	21630	7903	4052	36805	33455	20788	1792	1774
Orange County Div 4		21/20	7903	4052	36805	33455	20788	1792	1774
Orange County Water District Orange County Water District	6614 6614	21630 21630	7903						
Division 6				29	196	5 165	i 104	11	10
Sunset Beach Sanitary District Historical 2010 - 48th	33 6614	98 21630	31 7903						
Congressional District							9029	845	5 798
Historical 2010 - 34th Senate District	2767	10091	3498	187					
Historical 2010 - 37th Senate	3847	11539	4405	217	20667	18582	2 11759	947	976
District Historical 2010 - 72nd	2966	10518	3702	198	1713	5 15754	9486	900	853
Assembly District	3648	11112	4201	206	19670	0 1770	11302	892	921
Historical 2010 - 74th Assembly District									
Historical 2010 - State Board of Equalization (4th District)	6614	21630	7903	405	3680	5 3345	5 20788		
		21630	7903	405	3680	3345	5 20788	179	2 1774

		CITY OF HUNTINGTON BEACH Member, City Council
Grand Totals		
	ALPERAN	
	AIR	
	VERA FAIR	
District		
Orange County Orange County	6325 6325	
47th Congressional District	6325	
36th Senate District	6325	
70th Assembly District	511	
72nd Assembly District	5814	8
1st Supervisorial District	6325	
Huntington Beach	6325	
State Board of Equalization (4th District)	6325	
County Board of Education Trustee Area 2	6325	
Coast Community College	6325	
District Coast Community College	1643	
District Trustee Area 1 Coast Community College	3749	
District Trustee Area 3		
Coast Community College District Trustee Area 4	933	
Fountain Valley School District	653	
Huntington Beach City School District	2927	
Huntington Beach City School	530	
District Trustee Area 1 Huntington Beach City School	629	
District Trustee Area 2 Huntington Beach City School	540	
District Trustee Area 3 Huntington Beach City School	660	
District Trustee Area 4		
Huntington Beach City School District Trustee Area 5	568	
Ocean View School District	2465	
Westminster School District	271	
Westminster School District Trustee Area 5	271	
Huntington Beach Union High School District	6316	
Los Alamitos Unified School District	9	
Los Alamitos Unified School	9	
District Trustee Area 4 Municipal Water District Of	6325	
Orange County		
Municipal Water District of Orange County Div 4	6325	
Orange County Water District	6325	
Orange County Water District Division 6	6325	
Sunset Beach Sanitary District	20	
Historical 2010 - 48th Congressional District	6325	
Historical 2010 - 34th Senate	2711	
District Historical 2010 - 37th Senate	3614	
District Historical 2010 - 72nd	2884	
Assembly District Historical 2010 - 74th	3441	
Assembly District		
Historical 2010 - State Board of	6325	
Equalization (4th District) Historical 2010 - 2nd	6325	

District Results Report - November 08, 2022

No. Contraction	The Es		CII	TY OF HUNTH	NGTON BE/	XCH Mombe	or, City Coun	ıdl	225		
Grand Totals	c	ŧ	6	INOUYE	BRITTON	N	RLEY	OSCAR D. RODRIGUEZ	. REIDER	VAN DER MARK	aleR
District	Registration	Ballots Cast	Turnout (%)	KENNETH INOUYE	BOBBY BR	PAT BURNS	BRIAN BURLEY	OSCAR D.	ROBERT V. REIDER	GRACEY	MIKE VOGLER
Historical 2010 - County Board of Education Trustee Area 2	133,281	82,916	62.2	20029	4639	37266	12555	18602	978	33833	5153
Vote Center Totals	133,281	14,718	11.0	1,586	639	9,098	2,480	1,380	147	8,598	668
Vote by Mail Totals	133,281	68,198	51.2	18,443	4,000	28,168	10,075	17,222	831	25,235	4,485
Grand Totals	133,281	82,916	62.2	20,029	4,639	37,266	12,555	18,602	978	33,833	5,153

District Results Report - November 08, 2022



CITY OF HUNTINGTON BEACH Member, City Council

Grand Totals

District	VERA FAIR
Historical 2010 - County Board of Education Trustee Area 2	6325
Vote Center Totals	832
Vote by Mall Totals	5,493
Grand Totals	6,325

District Results Report - November 08, 2022

CITY OF HUNTINGTON BEACH City Attorney

.

Vote Center Totals Oracle Center Totals District 20 </th <th>10,072 10,072 10,072 10,072 674 9,398 10,072 10,072 10,072</th>	10,072 10,072 10,072 10,072 674 9,398 10,072 10,072 10,072
Orange County 133,281 14,718 11.0 2,569 Orange County 133,281 14,718 11.0 2,569 47th Congressional District 133,281 14,718 11.0 2,569 36th Senate District 133,281 14,718 11.0 2,569 70th Assembly District 10,774 1,071 9.9 224 72nd Assembly District 122,507 13,647 11.1 2,345 1st Supervisorial District 133,281 14,718 11.0 2,569 Huntington Beach 133,281 14,718 11.0 2,569 State Board of Equalization 133,281 14,718 11.0 2,569 Gounty Board of Equalization 133,281 14,718 11.0 2,569 Coast Community College 133,281 14,718 11.0 2,569 District 133,281 14,718 11.0 2,569 Coast Community College 133,281 14,718 11.0 2,569 District 133,281 14,718	10,072 10,072 10,072 10,072 674 9,398 10,072 10,072
Orange County 133,281 14,718 11.0 2,569 Orange County 133,281 14,718 11.0 2,569 47th Congressional District 133,281 14,718 11.0 2,569 36th Senate District 133,281 14,718 11.0 2,569 70th Assembly District 10,774 1,071 9.9 224 72nd Assembly District 122,507 13,647 11.1 2,345 1st Supervisorial District 133,281 14,718 11.0 2,569 Huntington Beach 133,281 14,718 11.0 2,569 State Board of Equalization 133,281 14,718 11.0 2,569 Gounty Board of Equalization 133,281 14,718 11.0 2,569 Coast Community College 133,281 14,718 11.0 2,569 District 133,281 14,718 11.0 2,569 Coast Community College 133,281 14,718 11.0 2,569 District 133,281 14,718	10,072 10,072 10,072 10,072 674 9,398 10,072 10,072
Orange County 133,281 14,718 11.0 2,569 Orange County 133,281 14,718 11.0 2,569 47th Congressional District 133,281 14,718 11.0 2,569 36th Senate District 133,281 14,718 11.0 2,569 70th Assembly District 10,774 1,071 9.9 224 72nd Assembly District 122,507 13,647 11.1 2,345 1st Supervisorial District 133,281 14,718 11.0 2,569 Huntington Beach 133,281 14,718 11.0 2,569 State Board of Equalization 133,281 14,718 11.0 2,569 Gounty Board of Education 133,281 14,718 11.0 2,569 Coast Community College 133,281 14,718 11.0 2,569 District 133,281 14,718 11.0 2,569 Coast Community College 133,281 14,718 11.0 2,569 District 133,281 14,718 <td>10,072 10,072 10,072 10,072 674 9,398 10,072 10,072</td>	10,072 10,072 10,072 10,072 674 9,398 10,072 10,072
Orange County 133,281 14,718 11.0 2,569 Orange County 133,281 14,718 11.0 2,569 47th Congressional District 133,281 14,718 11.0 2,569 36th Senate District 133,281 14,718 11.0 2,569 70th Assembly District 10,774 1,071 9.9 224 72nd Assembly District 122,507 13,647 11.1 2,345 1st Supervisorial District 133,281 14,718 11.0 2,569 Huntington Beach 133,281 14,718 11.0 2,569 State Board of Equalization 133,281 14,718 11.0 2,569 Gounty Board of Education 133,281 14,718 11.0 2,569 Coast Community College 133,281 14,718 11.0 2,569 District 133,281 14,718 11.0 2,569 Coast Community College 133,281 14,718 11.0 2,569 District 133,281 14,718 <td>10,072 10,072 10,072 10,072 674 9,398 10,072 10,072</td>	10,072 10,072 10,072 10,072 674 9,398 10,072 10,072
Orange County 133,281 14,718 11.0 2,569 Orange County 133,281 14,718 11.0 2,569 47th Congressional District 133,281 14,718 11.0 2,569 36th Senate District 133,281 14,718 11.0 2,569 70th Assembly District 10,774 1,071 9.9 224 72nd Assembly District 122,507 13,647 11.1 2,345 1st Supervisorial District 133,281 14,718 11.0 2,569 Huntington Beach 133,281 14,718 11.0 2,569 State Board of Equalization 133,281 14,718 11.0 2,569 Gounty Board of Education 133,281 14,718 11.0 2,569 Coast Community College 133,281 14,718 11.0 2,569 District 133,281 14,718 11.0 2,569 Coast Community College 133,281 14,718 11.0 2,569 District 133,281 14,718 <td>10,072 10,072 10,072 10,072 674 9,398 10,072 10,072</td>	10,072 10,072 10,072 10,072 674 9,398 10,072 10,072
Orange County 133,281 14,718 11.0 2,569 Orange County 133,281 14,718 11.0 2,569 47th Congressional District 133,281 14,718 11.0 2,569 36th Senate District 133,281 14,718 11.0 2,569 70th Assembly District 10,774 1,071 9.9 224 72nd Assembly District 122,507 13,647 11.1 2,345 1st Supervisorial District 133,281 14,718 11.0 2,569 Huntington Beach 133,281 14,718 11.0 2,569 State Board of Equalization 133,281 14,718 11.0 2,569 Gounty Board of Education 133,281 14,718 11.0 2,569 Coast Community College 133,281 14,718 11.0 2,569 District 133,281 14,718 11.0 2,569 Coast Community College 133,281 14,718 11.0 2,569 District 133,281 14,718 <td>10,072 10,072 10,072 10,072 674 9,398 10,072 10,072</td>	10,072 10,072 10,072 10,072 674 9,398 10,072 10,072
Orange County 133,281 14,718 11.0 2,569 Orange County 133,281 14,718 11.0 2,569 47th Congressional District 133,281 14,718 11.0 2,569 36th Senate District 133,281 14,718 11.0 2,569 70th Assembly District 10,774 1,071 9.9 224 72nd Assembly District 122,507 13,647 11.1 2,345 1st Supervisorial District 133,281 14,718 11.0 2,569 Huntington Beach 133,281 14,718 11.0 2,569 State Board of Equalization 133,281 14,718 11.0 2,569 Gounty Board of Education 133,281 14,718 11.0 2,569 Coast Community College 133,281 14,718 11.0 2,569 District 133,281 14,718 11.0 2,569 Coast Community College 133,281 14,718 11.0 2,569 District 133,281 14,718 <td>10,072 10,072 10,072 10,072 674 9,398 10,072 10,072</td>	10,072 10,072 10,072 10,072 674 9,398 10,072 10,072
Orange County 133,281 14,718 11.0 2,569 47th Congressional District 133,281 14,718 11.0 2,569 36th Senate District 133,281 14,718 11.0 2,569 36th Senate District 133,281 14,718 11.0 2,569 70th Assembly District 10,774 1,071 9.9 224 72nd Assembly District 122,507 13,647 11.1 2,345 1st Supervisorial District 133,281 14,718 11.0 2,569 Huntington Beach 133,281 14,718 11.0 2,569 State Board of Equalization 133,281 14,718 11.0 2,569 Gounty Board of Education 133,281 14,718 11.0 2,569 Coast Community College 133,281 14,718 11.0 2,569 District 133,281 14,718 11.0 2,569 Coast Community College 36,849 3,643 9.9 692 District 132,281 14,718<	10,072 10,072 10,072 674 9,398 10,072 10,072
47th Congressional District 133,281 14,718 11.0 2,569 36th Senate District 133,281 14,718 11.0 2,569 70th Assembly District 10,774 1,071 9.9 224 72nd Assembly District 122,507 13,647 11.1 2,345 1st Supervisorial District 133,281 14,718 11.0 2,569 Huntington Beach 133,281 14,718 11.0 2,569 State Board of Equalization 133,281 14,718 11.0 2,569 State Board of Equalization 133,281 14,718 11.0 2,569 County Board of Education 133,281 14,718 11.0 2,569 Coast Community College 133,281 14,718 11.0 2,569 District	10,072 10,072 674 9,398 10,072 10,072
36th Senate District 133,281 14,718 11.0 2,569 70th Assembly District 10,774 1,071 9.9 224 72nd Assembly District 122,507 13,647 11.1 2,345 1st Supervisorial District 133,281 14,718 11.0 2,569 Huntington Beach 133,281 14,718 11.0 2,569 State Board of Equalization 133,281 14,718 11.0 2,569 County Board of Education 133,281 14,718 11.0 2,569 County Board of Education 133,281 14,718 11.0 2,569 Coast Community College 133,281 14,718 11.0 2,569 District	10,072 674 9,398 10,072 10,072
70th Assembly District 10,774 1,071 9.9 224 72nd Assembly District 122,507 13,647 11.1 2,345 1st Supervisorial District 133,281 14,718 11.0 2,569 Huntington Beach 133,281 14,718 11.0 2,569 State Board of Equalization 133,281 14,718 11.0 2,569 County Board of Education 133,281 14,718 11.0 2,569 County Board of Education 133,281 14,718 11.0 2,569 Cost Community College 133,281 14,718 11.0 2,569 District	674 9,398 10,072 10,072
72nd Assembly District 122,507 13,647 11.1 2,345 1st Supervisorial District 133,281 14,718 11.0 2,569 Huntington Beach 133,281 14,718 11.0 2,569 State Board of Equalization 133,281 14,718 11.0 2,569 County Board of Equation 133,281 14,718 11.0 2,569 County Board of Education 133,281 14,718 11.0 2,569 Cost Community College 133,281 14,718 11.0 2,569 District	9,398 10,072 10,072
1st Supervisorial District 133,281 14,718 11.0 2,569 Huntington Beach 133,281 14,718 11.0 2,569 State Board of Equalization 133,281 14,718 11.0 2,569 (4th District) 133,281 14,718 11.0 2,569 County Board of Education 133,281 14,718 11.0 2,569 Trustee Area 2 1 11.0 2,569 Coast Community College 133,281 14,718 11.0 2,569 District 1 2,569 11.1 2,569 Coast Community College 36,849 3,643 9.9 692 District Trustee Area 1 1.0 2,569 11.4 1,516	10,072 10,072
State Board of Equalization 133,281 14,718 11.0 2,569 (4th District) 133,281 14,718 11.0 2,569 County Board of Education 133,281 14,718 11.0 2,569 Trustee Area 2 133,281 14,718 11.0 2,569 Coast Community College 133,281 14,718 11.0 2,569 District 0 3,649 3,643 9.9 692 Coast Community College 36,849 3,643 9.9 692 District Trustee Area 1 - - - - Coast Community College 78,619 8,988 11.4 1,516	
(41h District)133,28114,71811.02,569Coast Community College133,28114,71811.02,569District2222Coast Community College36,8493,6439.9692District Trustee Area 1222Coast Community College78,6198,98811.41,516	10,072
County Board of Education 133,281 14,718 11.0 2,569 Trustee Area 2 133,281 14,718 11.0 2,569 Coast Community College 133,281 14,718 11.0 2,569 District	
Coast Community College 133,281 14,718 11.0 2,569 District Coast Community College 36,849 3,643 9.9 692 District Trustee Area 1 Coast Community College 78,619 8,988 11.4 1,516	10,072
District Trustee Årea 1 Coast Community College 78,619 8,988 11.4 1,516	10,072
	2,417
District Trustee Area 3	6,228
Coast Community College 17,813 2,087 11.7 361 District Trustee Area 4 Fountain Valley School District 11,865 1,303 11.0 224	1,427 915
Huntington Beach City School 60,088 7,205 12.0 1,176 District	4,995
Huntington Beach City School 12,517 1,444 11.5 214 District Trustee Area 1	1,053
Huntington Beach City School 11,731 1,326 11.3 233 District Trustee Area 2	922
Huntington Beach City School 11,747 1,523 13.0 259 District Trustee Area 3 Unstitute Trustee Area 3 Unstitute Trustee Area 3	999
Huntington Beach City School 11,896 1,352 11.4 237 District Trustee Area 4 Huntington Beach City School 12,197 1,560 12.8 233	935 1,086
District Trustee Area 5 Ocean View School District 55,879 5,693 10.2 1,074	3,829
Westminster School District 5,259 504 9.6 92	325
Westminster School District 5,259 504 9.6 92 Trustee Area 5	325
Huntington Beach Union High 133,091 14,705 11.0 2,566 School District Los Alamitos Unified School 190 13 6.8 3	10,054
Los Alamitos Unified School 190 13 6.8 3 District Los Alamitos Unified School 190 13 6.8 3	8
District Trustee Area 4 Munkipal Water District Of 133,281 14,718 11.0 2,569	10,072
Orange County Municipal Water District of 133,281 14,718 11.0 2,569	10,072
Orange County Div 4 Orange County Water District 133,281 14,718 11.0 2,569	10,072
Orange County Water District 133,281 14,718 11.0 2,569 Division 6	10,072
Sunset Beach Sanitary District 630 105 16.7 16	58
Historical 2010 - 48th 133,281 14,718 11.0 2,569 Congressional District	10,072
Historical 2010 - 34th Senate 61,825 6,283 10.2 1,165 District District 2010 - 27th Secole 71 455 8,425 11.8 1,404	4,225
Historical 2010 - 37th Senate 71,456 8,435 11.8 1,404 District Historical 2010 - 72nd 65,299 6,686 10.2 1,235	5,847 4,511
Assembly District Historical 2010 - 74th 67,982 8,032 11.8 1,334	5,561
Assembly District Historical 2010 - State Board of 133,281 14,718 11.0 2,569	10,072
Equalization (4th District) Historical 2010 - 2nd 133,281 14,718 11.0 2,569 Supervisorial District	

Page 2906

CITY OF HUNTINGTON BEACH City Attorney **Vote Center Totals** MICHAEL E. GATES SCOTT F. FIELD Registration Ballots Cast Turnout (%) District Historical 2010 - County Board of Education Trustee Area 2 11.0 10,072 133,281 14,718 2,569 2,569 10,072 Vote Center Totals 133,281 14,718 11.0

CITY OF HUNTINGTON BEACH City Attorney

Page 2907

Vote by Mail

Totals					
District	Registration	Ballots Cast	Turnout (%)	SCOTT F. FIELD	MICHAEL E. GATES
Orange County	133,281	68,198	51.2	22968	34619
Orange County	133,281	68,198	51.2	22968	34619
47th Congressional District	133,281	68,198	51.2	22968	34619
36th Senate District	133,281	68,198	51.2	22968	34619
70th Assembly District	10,774	4,404	40.9	1571	1987
72nd Assembly District	122,507	63,794	52.1	21397	32632
1st Supervisorial District	133,281	68,198	51.2	22968	34619
Huntington Beach	133,281	68,198	51.2	22968	34619
State Board of Equalization (4th District)	133,281	68,198	51.2	22968	34619
County Board of Education Trustee Area 2	133,281	68,198	51.2	22968	34619
Coast Community College District	133,281	68,198	51.2	22968	34619
Coast Community College District Trustee Area 1	36,849	18,357	49.8	6249	9301
Coast Community College District Trustee Area 3	78,619	40,245	51.2	13503	20457
Coast Community College District Trustee Area 4	17,813	9,596	53.9	3216	4861
Fountain Valley School District	11,865	6,363	53.6	2133	3217
Huntington Beach City School District Huntington Beach City School	60,088 12,517	31,606 7,123	52.6 56.9	10455	16255 4030
District Trustee Area 1 Huntington Beach City School	11,731	6.183	52.7	2091	3045
District Trustee Area 2 Huntington Beach City School	11,747	5,635	48.0	1953	2725
District Trustee Area 3 Huntington Beach City School	11,896	6,232	52.4	2177	3143
District Trustee Area 4 Huntington Beach City School	12,197	6,433	52.7	2212	3312
District Trustee Area 5					
Ocean View School District	\$5,879	27,456	49.1	9481	13709
Westminster School District	5,259	2,643	50.3	859	1369
Westminster School District Trustee Area 5 Huntington Beach Union High	5,259 133,091	2,643 68,068	50.3 51.1	859 22928	1369 34550
School District Los Alamitos Unified School	190	130	68.4	40	54550
District Los Alamitos Unified School	190	130	68.4	40	69
District Trustee Area 4 Municipal Water District Of	133,281	68,198	51.2	22968	34619
Orange County Municipal Water District of	133,281	68,198	51.2	22968	34619
Orange County Div 4 Orange County Water District	133,281	68,198	51.2	22968	34619
Orange County Water District Division 6	133,281	68,198	51.2	22968	34619
Sunset Beach Sanitary District	630	343	54.4	111	156
Historical 2010 - 48th Congressional District	133,281	68,198	51.2	22968	34619
Historical 2010 - 34th Senate District	61,825	30,853	49.9	10493	15583
Historical 2010 - 37th Senate District	71,456	37,345	52.3	12475	19036
Historical 2010 - 72nd Assembly District	65,299	32,517	49.8	10995	16481
Historical 2010 - 74th Assembly District	67,982	35,681	52.5	11973	18138
Historical 2010 - State Board of Equalization (4th District)	133,281	68,198	51.2	22968	34619
Historical 2010 - 2nd Supervisorial District	133,281	68,198	51.2	22968	34619

CITY OF HUNTINGTON BEACH City Attorney Vote by Mail Totals MICHAEL E. GATES SCOTT F. FIELD Registration Turnout (%) **Ballots** Cast District Historical 2010 - County Board of Education Trustee Area 2 133,281 68,198 51.2 22958 34619 22,968 34,619 Vote by Mail Totals 133,281 68,198 51.2

CITY OF HUNTINGTON BEACH City Attorney

2

Grand Totals

			-		5
				0	ATE
	c		0	ELC	0
	atio	Cast	t (%	E.	Ш
	stre	St	IOUT	F	HAI
District	Registration	Ballots	Turnout (%)	SCOTT F. FIELD	MICHAEL E. GATES
Drange County	133,281	82,916	62.2	25537	44691
Drange County	133,281	82,916	62.2	25537	44691
7th Congressional District	133,281	82,916	62.2	25537	44691
6th Senate District	133,281	82,916	62.2	25537	44691
Oth Assembly District	10,774	5,475	50.8	1795	2661
2nd Assembly District	122,507	77,441	63.2	23742	42030
st Supervisorial District	133,281	82,916	62.2	25537	44691
Funtington Beach	133,281	82,916	62.2 62.2	25537	44691 44691
tate Board of Equalization 4th District)	133,281	82,916		25537	
County Board of Education Trustee Area 2	133,281	82,916	62.2	25537	44691
oast Community College District	133,281	82,916	62.2	25537	44691
Coast Community College District Trustee Area 1	36,849	22,000	59.7	6941	11718
Coast Community College District Trustee Area 3	78,619	49,233	62.6	15019	26685
Coast Community College District Trustee Area 4	17,813	11,683	65.6	3577	6288
ountain Valley School District	11,865	7,666	64.6	2357	4132
luntington Beach City School Pistrict	60,088	38,811	64.6	11631	21250
luntington Beach City School Pistrict Trustee Area 1	12,517	8,567	68.4	2236	5083
luntington Beach City School District Trustee Area 2	11,731	7,509	64.0	2324	3967
luntington Beach City School District Trustee Area 3	11,747	7,158	60.9	2212	3724
luntington Beach City School District Trustee Area 4	11,896	7,584	63.8	2414	4078
luntington Beach City School District Trustee Area S	12,197	7,993	65.5	2445	4398
Ocean View School District	55,879	33,149	59.3	10555	17538
Vestminster School District	5,259	3,147	59.8	951	1694
Yestminster School District rustee Area 5	5,259	3,147	59.8	951	1694
Huntington Beach Union High School District	133,091	82,773	62.2	25494	44614
os Alamitos Unified School District	190	143	75.3	43	77
os Alamitos Unified School District Trustee Area 4	190	143	75.3	43	77
Municipal Water District Of Drange County	133,281	82,916	62.2	25537	44691
Nunicipal Water District of Drange County Div 4	133,281	82,916	62.2	25537	44691
Drange County Water District	133,281	82,916	62.2	25537	44691
Drange County Water District Division 6	133,281	82,916	62.2	25537	44691
Sunset Beach Sanitary District	630	448	71.1	127	224
listorical 2010 - 48th Congressional District	133,281	82,916	62.2	25537	44691
Historical 2010 - 34th Senate District	61,825	37,136	60.1	11658	19808
listorical 2010 - 37th Senate District	71,456	45,780	64.1	13879	24883
Historical 2010 - 72nd Assembly District	65,299	39,203	60.0	12230	20992
Historical 2010 - 74th Assembly District	67,982	43,713	64.3	13307	23699
	133,281	82,916	62.2	25537	44691
Historical 2010 - State Board of Equalization (4th District) Historical 2010 - 2nd	•		62.2		

CITY OF HUNTINGTON BEACH City Attorney **Grand Totals** MICHAEL E. GATES SCOTT F. FIELD Registration Turnout (%) **Ballots** Cast District Historical 2010 - County Board of Education Trustee Area 2 133,281 82,916 62.2 44691 25537 2,569 10,072 Vote Center Totals 133,281 14,718 11.0 Vote by Mall Totals 133,281 68,198 51.2 22,968 34,619 Grand Totals 62.2 44,691 133,281 82,916 25,537



November 8, 2022 Voter Turn Out

Vote Center Ballots Cast: Vote-By-Mail Ballots Cast: Total Ballots Cast: 14,718 68,198 82,916

Total Registrations – 133,281 (62.2% turnout)

November 8, 2022 Results - City Council

Candidates elected to serve as members of the Huntington Beach City Council:

Pat Burns37,266Tony Strickland36,805Gracey Van Der Mark33,833Casey McKeon33,455

November 8, 2022 Results - City Attorney

Candidate elected to serve as Huntington Beach City Attorney:

*Michael E. Gates 44,691

*INCUMBENT

November 8, 2022 Results – Ballot Measures

Measure L – Charter Amendment Measure 1

- Failed No (43,508), Yes (31,246)
- Measure M Charter Amendment Measure 2
 - Failed No (45,777), Yes (29,378)
- Measure N Charter Amendment Measure 3
 - Failed No (41,385), Yes (32,390)
- Measure O Ordinance that Taxes Cannabis Businesses if permitted in Huntington Beach
 - Passed Yes (42,771), No (35,463)

Recommended Action

Adopt Resolution No. 2022-69, "A Resolution of the City Council of the City of Huntington Beach, California, Reciting the Facts of the General Municipal Election Held on November 8, 2022, Declaring the Results and Such Other Matters as Provided by Law."